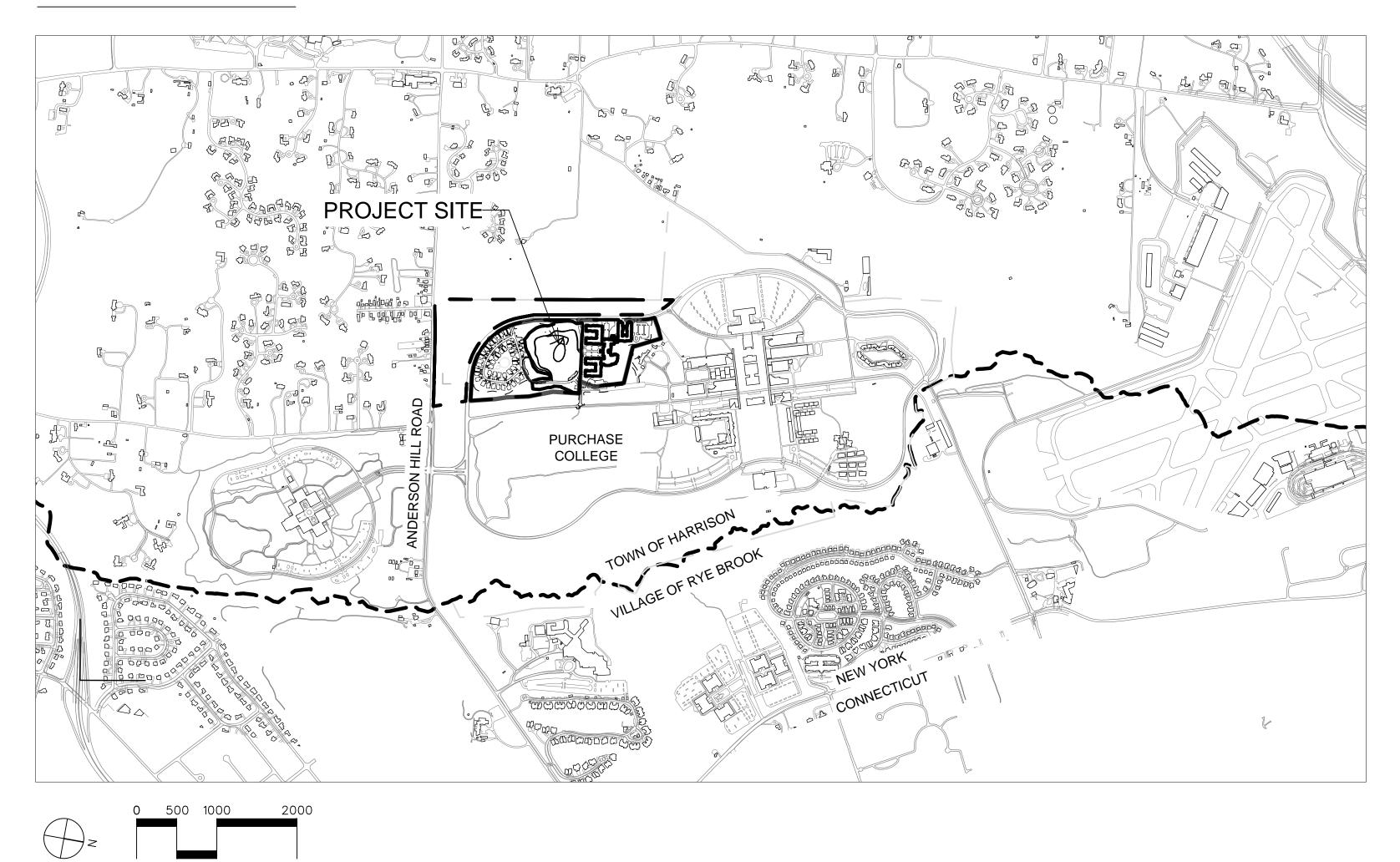
STATE UNIVERSITY OF NEW YORK (SUNY) PURCHASE COLLEGE

735 ANDERSON HILL ROAD PURCHASE, NEW YORK

LANDFILL CLOSURE WORK PLAN

NYSDEC CASE No. R3-20180627-127 OCTOBER 1, 2020 REVISED JANUARY 20, 2021

LOCATION MAP



LIST OF DE	SCALE	
CIVIL / SIT	<u>E</u>	
	COVER SHEET.	1" = 1000'
LC-1.0	GENERAL NOTES & LEGEND	
LC-1.1	EXISTING LANDFILL CONDITIONS	1" = 50 '
LC-1.2	LANDFILL SAMPLING PLAN	1" = 50 '
LC-1.3	LANDFILL GAS SAMPLING PLAN	1" = 40 '
LC-2.0	LANDFILL SITE PREPARATION PLAN	1" = 50 '
LC-4.0	GRADING & LAYOUT PLAN	1" = 40 '
LC-4.1	STORM DRAIN PROFILES	1" = 40'H / 8'
LC-5.0	CROSS SECTIONS (SHEET 1)	1" = 40'H / 8
LC-5.1	CROSS SECTIONS (SHEET 2)	1" = 40'H / 8
LC-6.0	LANDFILL CAPPING DETAILS	AS SHOWN
LC-6.1	LANDFILL CAPPING DETAILS	AS SHOWN
LC-7.1	PLANTING PLAN	
LC-7.2	PLANTING DETAILS	AS SHOWN

SCALE: 1" = 1000"

Des Moine, IA 50309

Pine Brook, NJ 07058

GENERAL NOTES

1. WORK UNDER THIS CONTRACT CONSISTS OF: DEMOLITION, CLEARING AND GRUBBING, SOIL EROSION & SEDIMENT CONTROL, EARTH EXCAVATION, GRADING, REMOVAL OF EXCESS MATERIAL, EARTH RETENTION, STORM DRAINAGE AND STORMWATER MANAGEMENT FACILITIES, SITE LIGHTING, UTILITY TRENCHING AND INSTALLATION, MAINTENANCE & PROTECTION OF TRAFFIC, SIGNAGE, PAVEMENT MARKING, FENCING, TOPSOILING, SEEDING AND LANDSCAPING.

PLOTTED BY: DIVNEY TUNG SCHWALBE, LLP VERAS, HERIBERTO 1/19/2021 1:32:58 PM L:\796 SUNY PURCHASE\LANDFILL EARTHWORK\796 LANDFILL LC-1.0 GENERAL NOTES & LEGEND PLT.DWG

- 2. THE TITLE AND TOPOGRAPHIC SURVEY AND THE INFORMATION THEREBY OBTAINED ARE NOT GUARANTEED TO BE ACCURATE OR CORRECT BY THE OWNER, THE ARCHITECT, THE ENGINEER OR ANY OF THEIR AGENTS OR CONTRACTORS. ALTHOUGH REASONABLE CARE WAS USED IN THE DETERMINATION OF THIS INFORMATION, NO LIABILITY SHALL BE IMPOSED, NOR SHALL ANY CLAIM BY THE CONTRACTOR OR HIS SUB-CONTRACTORS BE ALLOWED FOR DAMAGES OR FOR EXTRA WORK BY REASON OF ANY INCORRECT INFORMATION OR INACCURACIES CONTAINED OR CONVEYED BY SUCH, OR BY REASON OF ANY CONDITIONS ON THE SITE WHICH ARE NOT DISCLOSED THEREBY.
- 3. THE CONTRACTOR ACKNOWLEDGES THAT THEY ASSUME ALL RISKS CONTINGENT UPON THE NATURE OF THE SUBSURFACE CONDITIONS ACTUALLY ENCOUNTERED IN PERFORMING THE WORK COVERED BY THE CONTRACT. SHOULD THE CONTRACTOR WISH TO PERFORM THEIR OWN SITE INVESTIGATIONS PRIOR TO SUBMITTING THEIR BID, ARRANGEMENTS MUST BE MADE WITH THE OWNER.
- 4. ALL WORK OF THIS CONTRACT SHALL CONFORM TO THESE CONTRACT DRAWINGS AND SPECIFICATIONS AS WELL AS TO THE APPLICABLE REQUIREMENTS OF THE NYSDEC AS WELL AS THE COGNIZANT PUBLIC UTILITY COMPANIES.
- 5. ALL PAVEMENT MARKINGS AND ALL TRAFFIC CONTROL SIGNAGE SHALL BE IN ACCORDANCE WITH THE NYSDOT MANUAL OF UNIFORM TRAFFIC CONTROL DEVICES, LATEST EDITION. SEE PROJECT SPECIFICATIONS FOR MORE DETAIL.
- 6. WORK OF THIS CONTRACT NOT SPECIFIED EITHER ON THE PLANS OR IN THE PROJECT TECHNICAL SPECIFICATIONS SHALL CONFORM TO THE NYS DEPT. OF TRANSPORTATION CONSTRUCTION STANDARDS SET FORTH IN ITS "STANDARD SPECIFICATIONS, CONSTRUCTION AND MATERIALS" MANUAL PUBLISHED BY THE NYSDOT DESIGN AND CONSTRUCTION DIVISION, DATED MAY 1, 2008 INCLUDING ALL LATEST AMENDMENTS
- 7. ALL PROJECT RELATED LINES AND GRADES ARE TO BE ESTABLISHED BY A LICENSED SURVEYOR REGISTERED TO PRACTICE IN THE STATE OF NEW YORK. THE OWNER WILL PROVIDE (2) HORIZONTAL AND VERTICAL BENCH MARKS.
- 8. LOCATIONS, ELEVATIONS, INVERTS AND SIZES OF EXISTING UTILITY LINES SHOWN ON THE PLANS ARE TO BE VERIFIED IN THE FIELD BY CAREFUL TEST EXCAVATIONS BY THE CONTRACTOR PRIOR TO STARTING THE WORK. ANY SUBSTANTIVE VARIATIONS FROM THE SURVEY DATA PROVIDED ARE TO BE BROUGHT TO THE ATTENTION OF THE ARCHITECT OR ENGINEER SO THAT APPROPRIATE DESIGN MODIFICATIONS MAY BE MADE. OTHER UTILITIES NOT SHOWN ON THESE PLANS MAY BE ENCOUNTERED IN THE FIELD. THE CONTRACTOR SHALL AT HIS OWN EXPENSE REPAIR OR REPLACE ANY STRUCTURES OR UTILITIES THAT IS DAMAGED DURING THE COURSE OF CONSTRUCTION AND SHALL CONSTANTLY PROCEED WITH CAUTION TO PREVENT UNDUE DAMAGE TO THE UTILITY AND POTENTIAL INTERRUPTION OF SERVICE.
- 9. EXISTING DRAINAGE AND UTILITY SYSTEMS ARE TO REMAIN IN SERVICE AT ALL TIMES. THEREFORE, THE CONTRACTOR SHALL TAKE CARE NOT TO DAMAGE EXISTING DRAINAGE OR UTILITY SYSTEMS WITHIN OR ADJACENT TO THE WORK SHOWN ON THESE DRAWINGS TO REMAIN. ANY DAMAGE CAUSED BY THE CONTRACTOR'S OPERATIONS SHALL IMMEDIATELY BE REPAIRED BY THE CONTRACTOR AT NO ADDITIONAL EXPENSE

AND TO THE SATISFACTION OF THE OWNER OR UTILITY COMPANY INVOLVED.

- 10.IF TEMPORARY UTILITY SERVICES ARE REQUIRED, THE CONTRACTOR SHALL SEE TO IT THAT THEY ARE PROVIDED AT NO ADDITIONAL COST TO THE OWNER, AND SHALL BE RESPONSIBLE FOR MAINTAINING SUCH TEMPORARY FACILITIES FOR THE DURATION OF THE CONTRACT WORK.
- 11.THE CONTRACTOR SHALL VERIFY IN THE FIELD, IN THE PRESENCE OF THE ENGINEER OR OWNER'S REPRESENTATIVE THE LOCATION OF ALL WORK COVERED BY THIS CONTRACT PRIOR TO THE START OF CONSTRUCTION IN ORDER TO ASSURE THAT UNNECESSARY PAVEMENT, TREE OR VEGETATION REMOVAL ARE AVOIDED. WORK SHALL NOT START UNTIL THIS FIELD VERIFICATION HAS BEEN MADE AND APPROVAL TO COMMENCE HAS BEEN OBTAINED FROM THE ENGINEER OR OWNER'S REPRESENTATIVE.
- 12.THE CONTRACTOR SHALL BE RESPONSIBLE FOR THE COORDINATION OF ALL TRADES REQUIRED BY THE CONTRACT WORK AND SHALL OBTAIN ALL REQUIRED BONDS, PERMITS, ETC. REQUIRED FOR THE EXECUTION OF THE WORK AND CONFORM THE WORK WITH ALL APPLICABLE CODES, RULES AND REGULATIONS OF THE GOVERNING AGENCIES. THE CONTRACTOR IN ACCORDANCE WITH NEW YORK STATE LAW (CODE RULE 53) SHALL BE RESPONSIBLE FOR NOTIFYING THE APPROPRIATE UTILITY COMPANY OR AGENCY PRIOR TO COMMENCING ANY EXCAVATION WORK AND SHALL NOTIFY THE "CALL BEFORE YOU DIG" HOTLINE @ 1-800-962-7962 PRIOR TO COMMENCING ANY CONSTRUCTION ACTIVITIES. AGENCIES SHALL BE GIVEN SEVENTY-TWO (72) HOURS ADVANCE NOTIFICATION PRIOR TO COMMENCING ANY CONSTRUCTION ACTIVITIES. CONTRACTOR WILL HIRE A UTILITY SURVEY COMPANY AT THEIR OWN EXPENSE TO SURVEY FOR ANY PRIVATE LINES, PIPES, CONDUITS ETC. WHICH ARE NOT IDENTIFIED BY PUBLIC UTILITY MARK-OUT. NO COMPENSATION FOR DAMAGE TO EXISTING LINE IF NOT PROPERLY SURVEYED BY CONTRACTOR.
- 13. THE CONTRACTOR'S ATTENTION IS DIRECTED TO THE FACT THAT OTHER CONTRACTORS MAY BE WORKING IN THE AREA ON OTHER CONSTRUCTION CONTRACTS LET BY THE OWNER AT THE SAME TIME THAT WORK IS PERFORMED UNDER THIS CONTRACT. THE CONTRACTOR SHALL BE AWARE OF THE NATURE AND EXTENT OF THIS OTHER WORK AND SHALL SCHEDULE AND CONDUCT HIS OPERATIONS SO THAT THERE WILL BE NO CONFLICT IN THE WORK.
- 14. SAFE AND ADEQUATE PEDESTRIAN AND VEHICULAR TRAFFIC FLOW SHALL BE MAINTAINED AT ALL TIMES TO THE EXISTING AND ADJACENT BUILDINGS WHILE THE WORK IS PROGRESSING. THE CONTRACTOR SHALL SUBMIT FOR APPROVAL OF THE OWNER A CONSTRUCTION SEQUENCE SCHEDULE AND PLAN FOR PEDESTRIAN AND VEHICULAR TRAFFIC FLOW.
- 15. ALL UNPAVED AREAS WITHIN THE WORK AREAS AND ALL AREAS DISTURBED DURING CONSTRUCTION ARE TO BE STABILIZED IN ACCORDANCE WITH THE NYSDEC APPROVED STORMWATER POLLUTION PREVENTION PLAN. UNLESS OTHERWISE DIRECTED BY THE OWNER, TURFED AREAS, DISTURBED BY REGRADING AND OTHER WORK OF CONTRACTOR, SHALL BE BROUGHT TO THE PROPER SUBGRADE ELEVATION, TOPSOIL TO A MINIMUM DEPTH OF 4 INCHES SHALL BE PLACED AND, LIMING, FERTILIZING AND SEEDING ACCOMPLISHED, AS SPECIFIED. THE CONTRACTOR SHALL WATER AND MAINTAIN THE SEEDED AREAS UNTIL THEY HAVE BECOME WELL ESTABLISHED.
- 16.EXISTING PAVEMENT WHICH IS TO REMAIN AND WHICH IS REMOVED OR DAMAGED DURING THE CONSTRUCTION WORK OF THIS CONTRACT IS TO BE RESTORED TO ITS ORIGINAL CONDITION OR AS DIRECTED BY THE OWNER'S REPRESENTATIVE.
- 17. THE CONTRACTOR SHALL ARRANGE FOR DISPOSAL OF ALL DEMOLITION DEBRIS, CLEARED AND GRUBBED MATERIAL, DEMOLISHED PAVEMENT AND MISCELLANEOUS UNSUITABLE MATERIAL RESULTING FROM THE OPERATIONS OF THIS CONTRACT, AT OFFSITE LOCATIONS, OR AS OTHERWISE DIRECTED BY THE OWNER. NO TREE STUMPS OR OTHER ORGANIC MATTER SHALL BE BURIED ON
- 18.UNLESS SPECIFICALLY SHOWN OR DIRECTED TO BE REMOVED, THE CONTRACTOR SHALL BE RESPONSIBLE FOR PROTECTING AGAINST DAMAGE TO ANY EXISTING TREES 4 INCH CALIPER AND GREATER IN THE AREA OF HIS CONSTRUCTION OPERATIONS. ANY SUCH PLANT MATERIAL NOT SO PROTECTED AND MAINTAINED SHALL BE REPLACED WITH NEW PLANT MATERIAL OF SIMILAR CALIPER OR AS DIRECTED BY THE OWNER AT THE BEGINNING OF THE FIRST GROWING SEASON WHICH FOLLOWS. EXISTING TREES IN AREAS TO BE GRADED SHALL BE RELOCATED AND MAINTAINED, TEMPORARILY, AND TRANSPLANTED UPON COMPLETION OF THE WORK AS DIRECTED THE OWNER. DAMAGE TO OTHER PLANTS SHALL BE REPLACED AT THE DISCRETION OF THE OWNER.

 19.UNLESS OTHERWISE SHOWN HEREON OR DIRECTED BY THE OWNER'S REPRESENTATIVE OR ENGINEER, THE CONTRACTOR
- SHALL MATCH THE MATERIALS, TYPES, THICKNESS AND QUALITY OF EXISTING BITUMINOUS CONCRETE PAVEMENTS, WALKWAYS AND CURBS WHICH ARE TO BE REPLACED.
- 20.AT NO TIME SHALL ANY EXCAVATED AREAS BE LEFT UNATTENDED UNLESS APPROPRIATE MARKING AND BARRICADING IS EMPLOYED.
 21.THE CONTRACTOR SHALL BE RESPONSIBLE FOR ADJUSTING ALL EXISTING UTILITY VALVES, MANHOLE FRAMES, COVERS, RIMS,
- 22.DURING THE COURSE OF THE WORK, THE CONTRACTOR SHALL MAINTAIN AN ACCURATE RECORD OF ANY AND ALL CHANGES RELATED TO FIELD CONDITIONS, INCLUDING AREAS OF ROCK EXCAVATION. UPON COMPLETION OF THE WORK, THE CONTRACTOR SHALL FILE WITH THE OWNER A COMPLETE SET OF "AS CONSTRUCTED" DRAWINGS PREPARED BY A NYS LICENSED LAND SURVEYOR SHOWING AND LOCATING ALL FEATURES OF THE WORK AS INSTALLED.

INVERTS AND HYDRANTS TO MEET NEW FINISH GRADE OR AS OTHERWISE REQURIED TO FUNCTION PROPERLY

- 23.SINCE THIS PROJECT INVOLVES CONSTRUCTION ADJACENT TO AN ACTIVE ROADWAY, IT IS IMPERATIVE THAT THE CONSTRUCTION BE CARRIED FORTH IN SUCH A MANNER AS TO INSURE THAT PROPER TRAFFIC FLOW IS MAINTAINED DURING CONSTRUCTION. THE CONTRACTOR SHALL PROVIDE MAINTENANCE AND PROTECTION OF TRAFFIC IN ACCORDANCE WITH THE MANUAL OF UNIFORM TRAFFIC CONTROL DEVICES (MUTCD) AND/OR THE PLANS.
- 24.THE CONTRACTOR IS RESPONSIBLE FOR THE REPLACEMENT AND RESTORATION OF ALL NATURAL AND MANMADE FEATURES WHETHER SHOWN ON THE PLANS OR ENCOUNTERED IN THE FIELD. IT IS THE INTENTION OF THE PLAN TO SHOW ONLY MAJOR FEATURES TO BE PROTECTED, RESTORED OR REPLACED.
- 25.TOPSOIL SHALL BE PLACED AND AREAS SHALL BE SEEDED AS SOON AS FINAL GRADES ARE ESTABLISHED ON PERMANENT SLOPES. SLOPES SHALL ALSO BE MULCHED.26.ALL DISTURBED AREAS IN PUBLIC R.O.W. SHALL BE REGRADED, TOPSOILED, SEEDED AND MULCHED.
- 27.PRIOR TO ANY SITE WORK, A CLEARING AND GRADING STAKEOUT SKETCH PREPARED BY A LICENSED PROFESSIONAL LAND SURVEYOR. THE STAKEOUT SKETCH SHALL BE USED TO CLEARLY IDENTIFY THE LIMITS OF DISTURBANCE AND TO ESTABLISH ALL
- 28.PRIOR TO THE COMMENCEMENT OF CONTRUCTION, AN OWNER OR OPERATOR SHALL HAVE EACH CONTRACTOR AND SUBCONTRACTOR THAT HAS BEEN IDENTIFIED AS BEING RESPONSIBLE FOR IMPLEMENTATION OF THE STORMWATER POLLUTION PREVENTION PLAN (SWPPP) IDENTIFY AT LEAST ONE EMPLOYEE FROM THEIR COMPANY (TRAINED CONTRACTOR) THAT HAS RECEIVED 4 HOURS OF ENDORSED E&SC TRAINING. THE TRAINED CONTRACTOR MUST BE ON SITE ON A DAILY BASIS WHEN SOIL DISTURBANCE ACTIVITIES ARE BEING PERFORMED AND WILL BE RESPONSIBLE FOR IMPLEMENTATION OF THE PRACTICES INCLUDED
- 29.AN OWNER OR OPERATOR OF A REGULATED CONTRUCTION PROJECT, WITH SOME EXCEPTIONS, SHALL HAVE A QUALIFIED INSPECTOR CONDUCT SPECIFIC SITE INSPECTIONS. CERTAIN QUALIFIED INSPECTORS WHO WORK ON THESE SITES (I.E., INDIVIDUALS WORKING UNDER DIRECT SUPERVISION OF, AND AT THE SAME COMPANY AS, A LICENSED PROFESSIONAL ENGINEER OR REGISTERED LANDSCAPE ARCHITECT OF NYS) ARE REQUIRED TO COMPLETE 4 HOURS OF E&SC TRAINING UNDER THE GENERAL PERMIT.
- 30.AT THE COMPLETION OF CONSTRUCTION (NOT PRIOR TO FINAL STABILIZATION INCLUDING PAVEMENT RESTORATION) ALL CATCH BASINS, DRAIN INLETS, MANHOLES, STORMWATER INFRASTRUCTURE, AND STORM CHAMBERS SHALL BE FLUSHED, VACUUMED, AND
- 31.A COMPREHENSIVE AS-BUILT SURVEY SHALL BE SUBMITTED UPON COMPLETION OF THE PROJECT. THE SURVEY SHALL CONFORM TO ALTA STANDARDS. ALL EASEMENTS, UTILITIES, RIMS, INVERTS, SURFACE IMPROVEMENTS (INCLUDING STRIPING) SHALL BE SUBMITTED TO THE OWNER'S REPRESENTATIVE. A DIGITAL COPY IN BOTH .PDF AND .DWG FORMAT IN THE NYS STATE PLANE NAD-83 AND NAVD-88 DATUM SHALL BE SUBMITTED.

LANDFILL CAP NOTES:

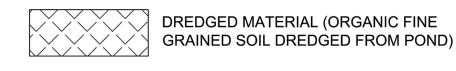
THE FINAL LANDFILL COVER WILL CONSIST OF A LANDSCAPED AREA THAT IS FORMED BY 2
 FEET OF SOIL CAP THAT MEET THE RESIDENTIAL SCO (TABLE 375-6.8(B)). THE TOP 6 INCHES
 OF THE SOIL CAP WILL BE OF QUALITY THAT IS SUITABLE FOR VEGETATION GROWTH.

2. ALL FINAL SLOPE SURFACES WILL BE VEGETATED IN ORDER TO PROVIDE ADEQUATE

SOIL-SEED CONTACT TO ENHANCE SEED GERMINATION, ENHANCE PLANT ROOT PENETRATION AND DEVELOPMENT, RETARD SOIL EROSION, AND IMPROVE WATER AVAILABILITY WITHIN THE ROOT ZONE.

3. THE EXISTING DREDGED MATERIAL (DM), WHICH WAS FOUND COMPLIANT WITH THE RESIDENTIAL SCO (PART 375-6.8(B)) DURING THE MAY 2020 SAMPLING (REPORTED TO THE NYSDEC IN A LETTER DATED JULY 31, 2020), WILL BE USED TO CONSTRUCT THE 2-FOOT SOIL CAP. AMENDMENTS MAY BE ADDED TO RENDER THE TOP 6-INCHES SUITABLE FOR USE AS TOP SOIL TO ENHANCE VEGETATION GROWTH.

LEGEND



· • • • • • SILT FENCE

----- PROPERTY LINE

—X—X—X— ORANGE CONSTRUCTION FENCE

TEMPORARY ACCESS ROUTE

CONSTRUCTION & DEMOLITION DEBRIS

(CONCRETE, MASONRY DEBRIS, WOOD,

NO EXCEEDANCES TO NYSDEC RSCO

STABILIZED CONSTRUCTION ENTRANCE

SOIL, PAPER, METAL)

EXCEEDED NYSDEC RSCO

Purchase College
LANDFILL CLOSURE

SUNY

WORK PLAN

Purchase, New York

NYSDEC CASE No. R3-20180627-127

APPLICANT

Purchase College

Purchase College Learning Corporation 735 Anderson Hill Road Purchase, NY 10577-1402

PLANNER, CIVIL ENGINEER

DIVNEY • TUNG • SCHWALBE

Divney Tung Schwalbe, LLP One North Broadway White Plains, NY 10601

P: 914.428.0010 F: 914.428.0017

OWNER
Purchase College Learning Corporation
735 Anderson Hill Road
Purchase, NY 10577-1402

LANDSCAPE ARCHITECT

MKW and Associates, LLC
39 Park Avenue

Rutherford, NJ 07070

SURVEYOR

THE CHAZEN COMPANIES
21 Fox Street

Poughkeepsie, NY 12601

ENVIROMENTAL /
GEOTECHNICAL ENGINEER
SESI Consulting Engineers, PC
12A Maple Avenue
Pine Brook, NJ 07058

WETLAND CONSULTANT
WILLIAM KENNY ASSOCIATES LLC
195 Tunxis Hill Cutoff South
Fairfield, CT 06825



NOTE: ALL SITE DESIGN CONCEPTS AND INFORMATION INDICATED OR REPRESENTED BY THIS DRAWING ARE OWNED BY AND ARE THE PROPERTY OF DIVNEY TUNG SCHWALBE, LLP. THIS DRAWING WAS CREATED AND DEVELOPED FOR USE ON, AND IN CONNECTION WITH, THE SPECIFIED PROJECT INDICATED HEREON AND SHALL NOT BE USED BY OR DISCLOSED TO ANY PERSON OR ENTITY WHATSOEVER WITHOUT THE WRITTEN PERMISSION OF DIVNEY TUNG SCHWALBE, LLP.

WRITTEN DIMENSIONS ON THIS DRAWING SHALL HAVE

PRECEDENCE OVER SCALED MEASUREMENTS. CONTRACTOR SHALL VERIFY AND BE RESPONSIBLE FOR ALL DIMENSIONS AND CONDITIONS ON THE JOB AND THIS OFFICE MUST BE NOTIFIED OF ANY VARIATIONS FROM DIMENSIONS AND CONDITIONS SHOWN BY THESE DRAWINGS.

LEGAL NOTICE: IT IS A VIOLATION OF ARTICLE 145 OF THE NEW

YORK STATE EDUCATION LAW FOR ANY PERSON TO ALTER THIS DOCUMENT IN ANY WAY EXCEPT AS PROVIDED IN SECTION 7209 (2), ARTICLE 145, NEW YORK STATE EDUCATION LAW.


© Copyright Divney Tung Schwalbe, LLP 2021 All rights reserved.

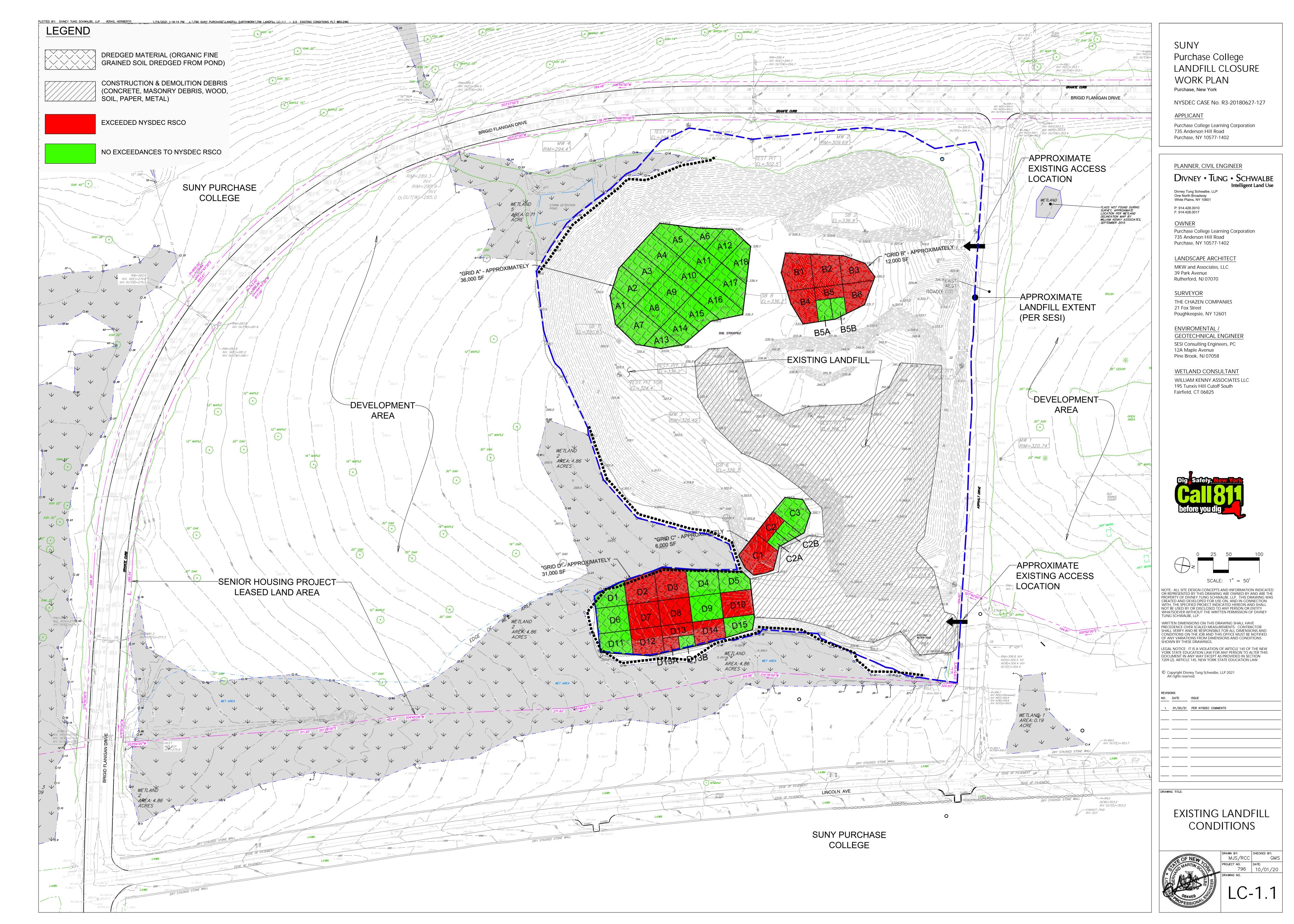
NO. DATE ISSUE

1	01/20/21	PER NYSDEC COMMENTS

DRAWING TITLE

GENERAL NOTES AND LEGEND





LEGEND:

EAST SECTION

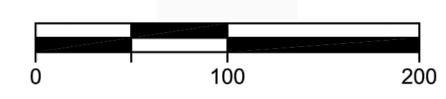
NORTH SECTION

SOUTH SECTION

EXISTING LAND FILL BOUNDARY

PROPOSED LANDFILL BOUNDARY

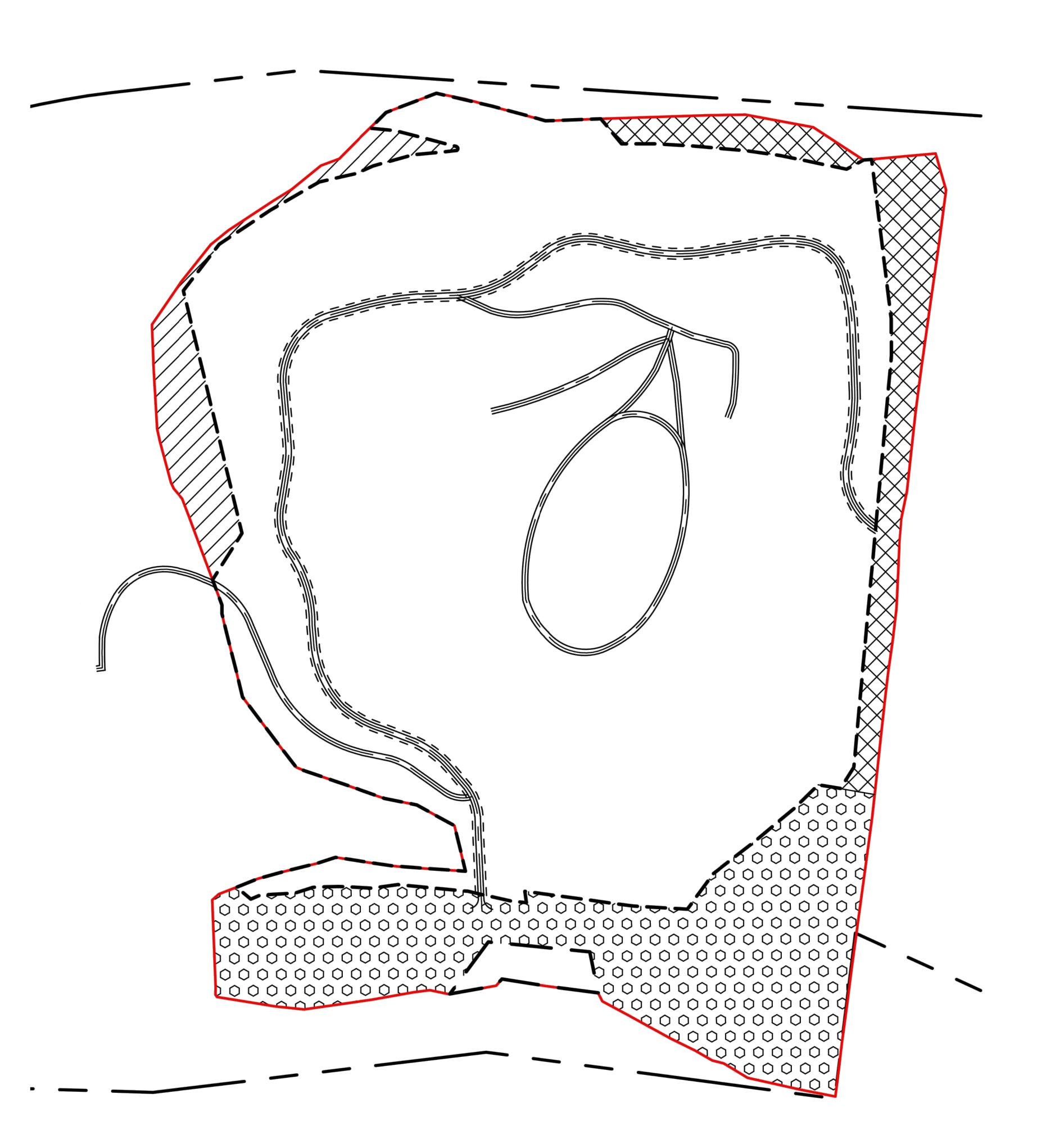
PROPERTY LINE



	North Section	East Section	South Section
Square Footage	25,660 SF	74,428 SF	14,837 SF
Total Number of Samples	3	8	2

PLOTTED BY: DIVNEY TUNG SCHWALBE, LLP VERAS, HERIBERTO 1/19/2021 1:35:42 PM L:\796 SUNY PURCHASE\LANDFILL EARTHWORK\796 LANDFILL LC-1.2 - 1.3 SESI PLAN PLT @50.DWG

- SAMPLE FREQUENCY IN ACCORDANCE WITH APPROVED LFCWP DATED MAY 2018 - ONE PER 10,000 SF (100'x100') GRID
- 2. ALL SAMPLES SHOULD BE SAMPLED FOR TCL/TAL +30 ANALYSIS
- 3. IF ANY SAMPLE EXCEEDS THE RESIDENTIAL SCO (PART 375-6.8(b)), ADDITIONAL EXCAVATION WILL CONTINUE UNTIL RESIDENTIAL STANDARDS HAVE BEEN MET



SUNY

Purchase College LANDFILL CLOSURE **WORK PLAN**

NYSDEC CASE No. R3-20180627-127

APPLICANT

Purchase, New York

Purchase College Learning Corporation 735 Anderson Hill Road Purchase, NY 10577-1402

PLANNER, CIVIL ENGINEER

DIVNEY • TUNG • SCHWALBE

Divney Tung Schwalbe, LLP One North Broadway White Plains, NY 10601

P: 914.428.0010 F: 914.428.0017

Purchase College Learning Corporation 735 Anderson Hill Road Purchase, NY 10577-1402

LANDSCAPE ARCHITECT MKW and Associates, LLC 39 Park Avenue

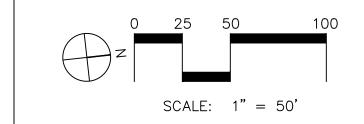
Rutherford, NJ 07070 SURVEYOR

THE CHAZEN COMPANIES 21 Fox Street Poughkeepsie, NY 12601

ENVIROMENTAL / GEOTECHNICAL ENGINEER SESI Consulting Engineers, PC 12A Maple Avenue Pine Brook, NJ 07058

WETLAND CONSULTANT WILLIAM KENNY ASSOCIATES LLC 195 Tunxis Hill Cutoff South Fairfield, CT 06825





NOTE: ALL SITE DESIGN CONCEPTS AND INFORMATION INDICATED OR REPRESENTED BY THIS DRAWING ARE OWNED BY AND ARE THE PROPERTY OF DIVNEY TUNG SCHWALBE, LLP. THIS DRAWING WAS CREATED AND DEVELOPED FOR USE ON, AND IN CONNECTION WITH, THE SPECIFIED PROJECT INDICATED HEREON AND SHALL NOT BE USED BY OR DISCLOSED TO ANY PERSON OR ENTITY WHATSOEVER WITHOUT THE WRITTEN PERMISSION OF DIVNEY TUNG SCHWALBE LLD


WRITTEN DIMENSIONS ON THIS DRAWING SHALL HAVE PRECEDENCE OVER SCALED MEASUREMENTS. CONTRACTOR SHALL VERIFY AND BE RESPONSIBLE FOR ALL DIMENSIONS AND CONDITIONS ON THE JOB AND THIS OFFICE MUST BE NOTIFIED OF ANY VARIATIONS FROM DIMENSIONS AND CONDITIONS

LEGAL NOTICE: IT IS A VIOLATION OF ARTICLE 145 OF THE NEW YORK STATE EDUCATION LAW FOR ANY PERSON TO ALTER THIS DOCUMENT IN ANY WAY EXCEPT AS PROVIDED IN SECTION 7209 (2), ARTICLE 145, NEW YORK STATE EDUCATION LAW.

© Copyright Divney Tung Schwalbe, LLP 2021 All rights reserved.

NO.	DATE	ISSUE
1_	01/20/21	PER NYSDEC COMMENTS
		-

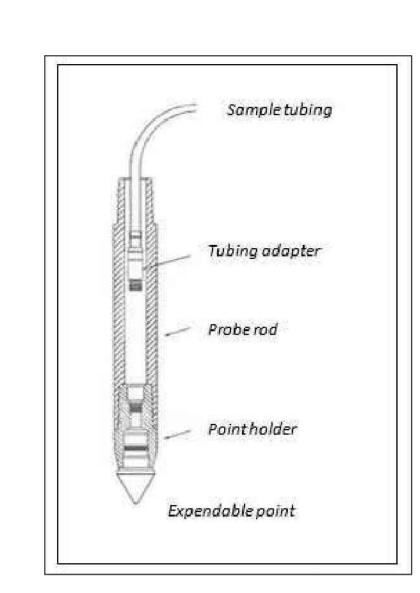
LANDFILL SAMPLING PLAN



DRAWN BY:
SESI DRAWN BY: CHECKED BY:
SESI SESI
PROJECT NO. DATE:
9065B 10/01/20



PLOTTED BY: DIVNEY TUNG SCHWALBE, LLP VERAS, HERIBERTO 1/19/2021 1:34:45 PM L:\796 SUNY PURCHASE\LANDFILL EARTHWORK\796 LANDFILL LC-1.2 - 1.3 SESI PLAN PLT @50.DWG



SOIL VAPOR POINT DETAIL

LEGEND:



- LFG SAMPLING POINT

- 1. TEMPORARY SOIL VAPOR PROBE TO BE INSTALLED EVERY 100 FEET TO DEPTH OF UTILITY ALONG ELECTRICAL CONDUIT WITHIN LANDFILL AREA. 2. LFG WILL BE SCREENED USING GEM 2000 LANDFILL GAS ANALYZER.
- 3. METHANE LEVELS TO BE REPORTED AS PERCENT OF LEL.

SUNY Purchase College LANDFILL CLOSURE **WORK PLAN** Purchase, New York

<u>APPLICANT</u> Purchase College Learning Corporation 735 Anderson Hill Road

NYSDEC CASE No. R3-20180627-127

PLANNER, CIVIL ENGINEER

DIVNEY • TUNG • SCHWALBE

Divney Tung Schwalbe, LLP One North Broadway White Plains, NY 10601 P: 914.428.0010 F: 914.428.0017

Purchase, NY 10577-1402

Purchase College Learning Corporation 735 Anderson Hill Road Purchase, NY 10577-1402

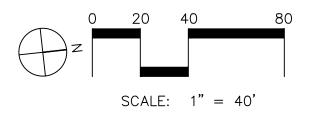
LANDSCAPE ARCHITECT MKW and Associates, LLC 39 Park Avenue Rutherford, NJ 07070

SURVEYOR THE CHAZEN COMPANIES 21 Fox Street Poughkeepsie, NY 12601

ENVIROMENTAL / GEOTECHNICAL ENGINEER SESI Consulting Engineers, PC 12A Maple Avenue Pine Brook, NJ 07058

WETLAND CONSULTANT WILLIAM KENNY ASSOCIATES LLC 195 Tunxis Hill Cutoff South Fairfield, CT 06825





NOTE: ALL SITE DESIGN CONCEPTS AND INFORMATION INDICATED OR REPRESENTED BY THIS DRAWING ARE OWNED BY AND ARE THE PROPERTY OF DIVNEY TUNG SCHWALBE, LLP. THIS DRAWING WAS CREATED AND DEVELOPED FOR USE ON, AND IN CONNECTION WITH, THE SPECIFIED PROJECT INDICATED HEREON AND SHALL NOT BE USED BY OR DISCLOSED TO ANY PERSON OR ENTITY WHATSOEVER WITHOUT THE WRITTEN PERMISSION OF DIVNEY TUNG SCHWALBE, LLP.

WRITTEN DIMENSIONS ON THIS DRAWING SHALL HAVE PRECEDENCE OVER SCALED MEASUREMENTS. CONTRACTOR SHALL VERIFY AND BE RESPONSIBLE FOR ALL DIMENSIONS AND CONDITIONS ON THE JOB AND THIS OFFICE MUST BE NOTIFIED OF ANY VARIATIONS FROM DIMENSIONS AND CONDITIONS SHOWN BY THESE DRAWINGS.


LEGAL NOTICE: IT IS A VIOLATION OF ARTICLE 145 OF THE NEW YORK STATE EDUCATION LAW FOR ANY PERSON TO ALTER THIS DOCUMENT IN ANY WAY EXCEPT AS PROVIDED IN SECTION 7209 (2), ARTICLE 145, NEW YORK STATE EDUCATION LAW.

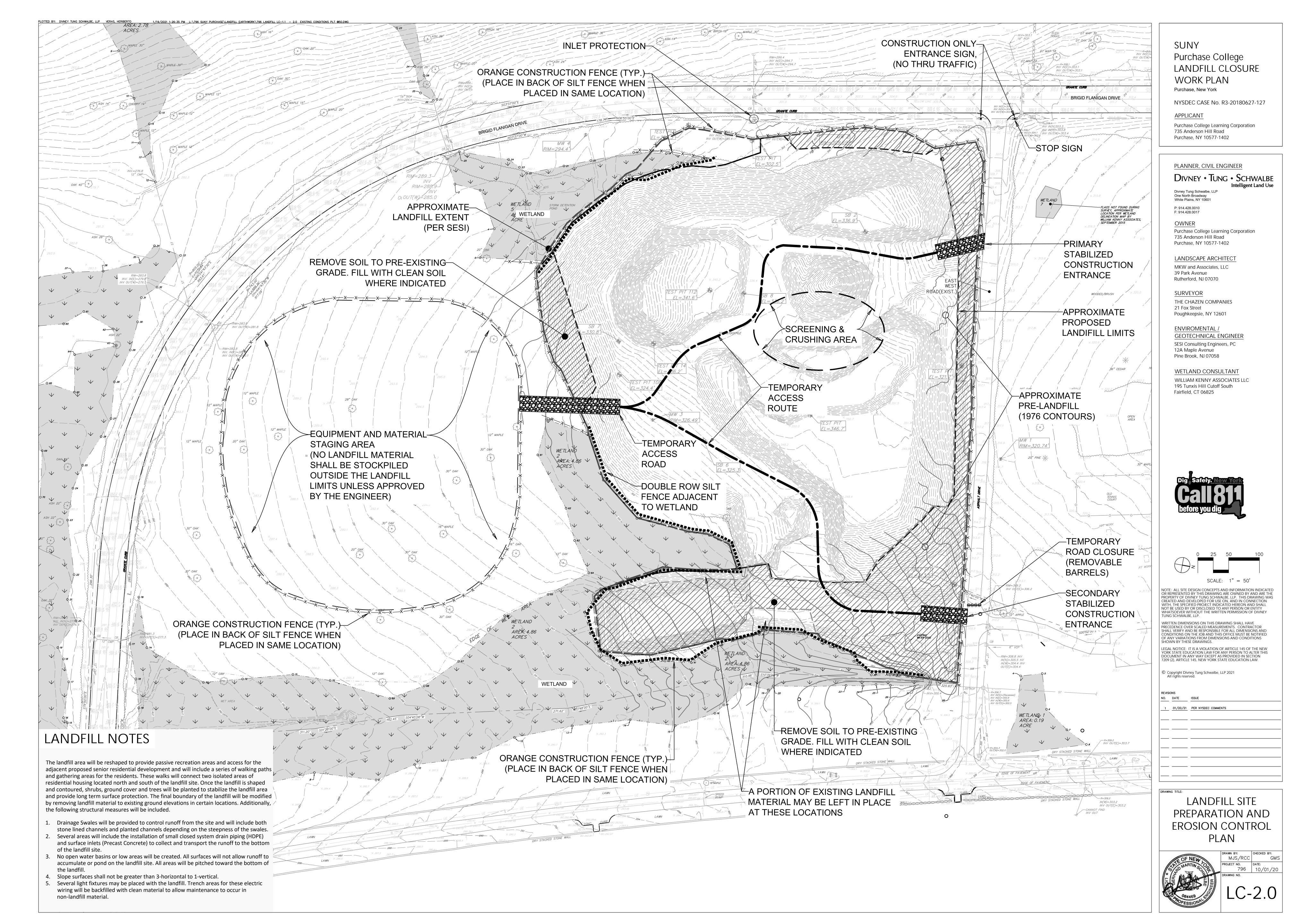
© Copyright Divney Tung Schwalbe, LLP 2021 All rights reserved.

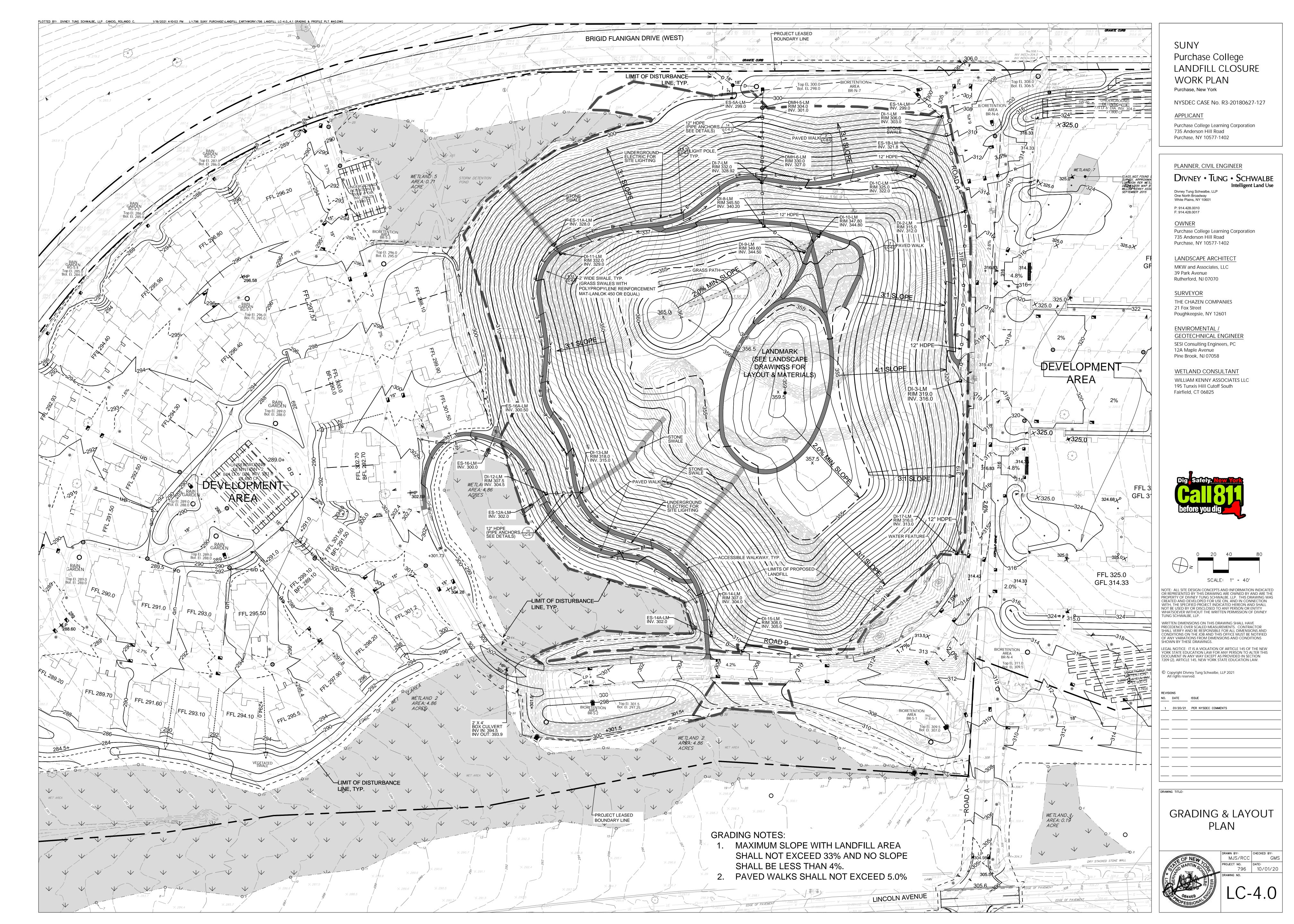
REVIS	IONS	
NO.	DATE	ISSUE
1	01/20/21	PER NYSDEC COMMENTS

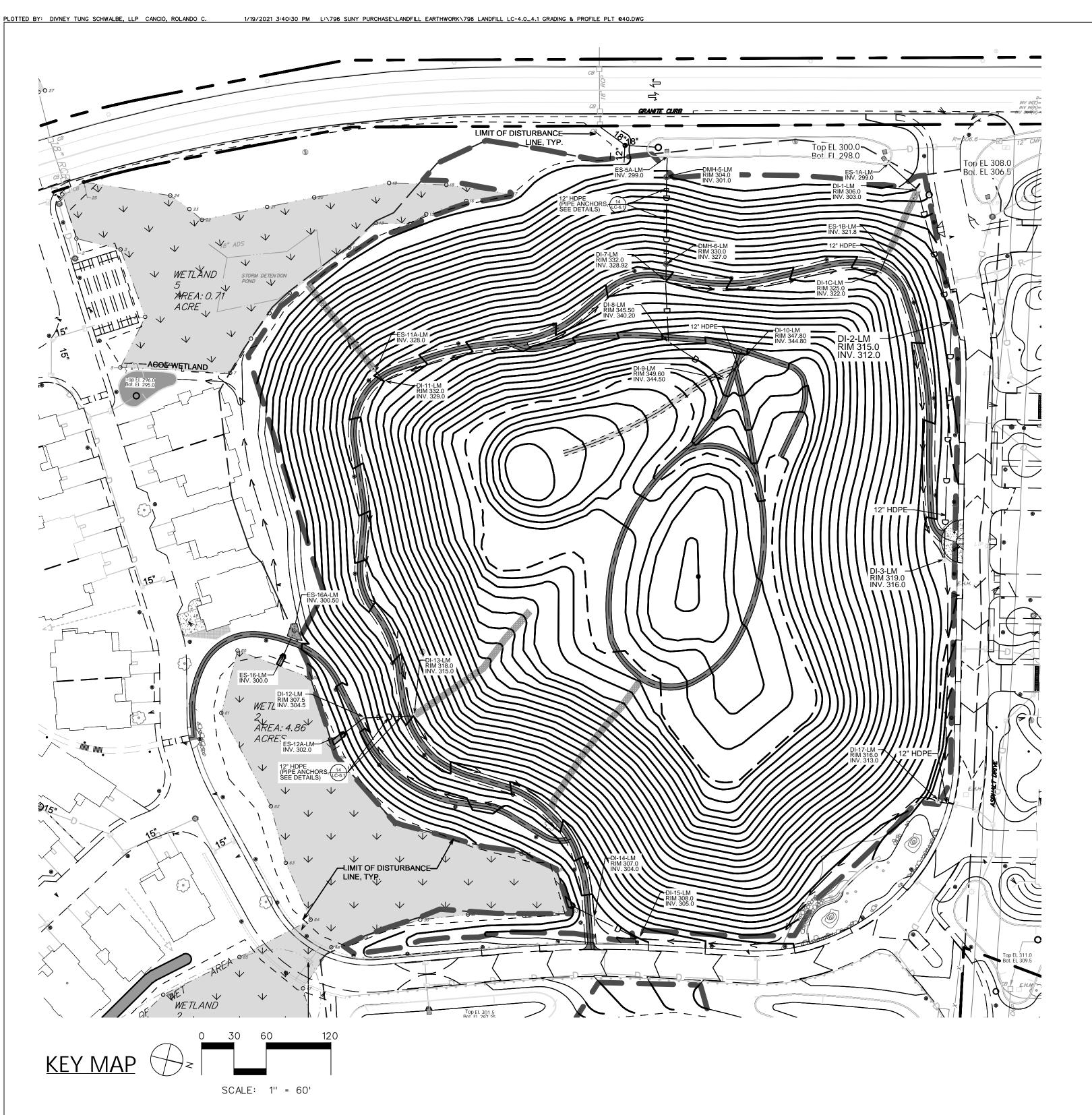
LANDFILL GAS SAMPLING PLAN

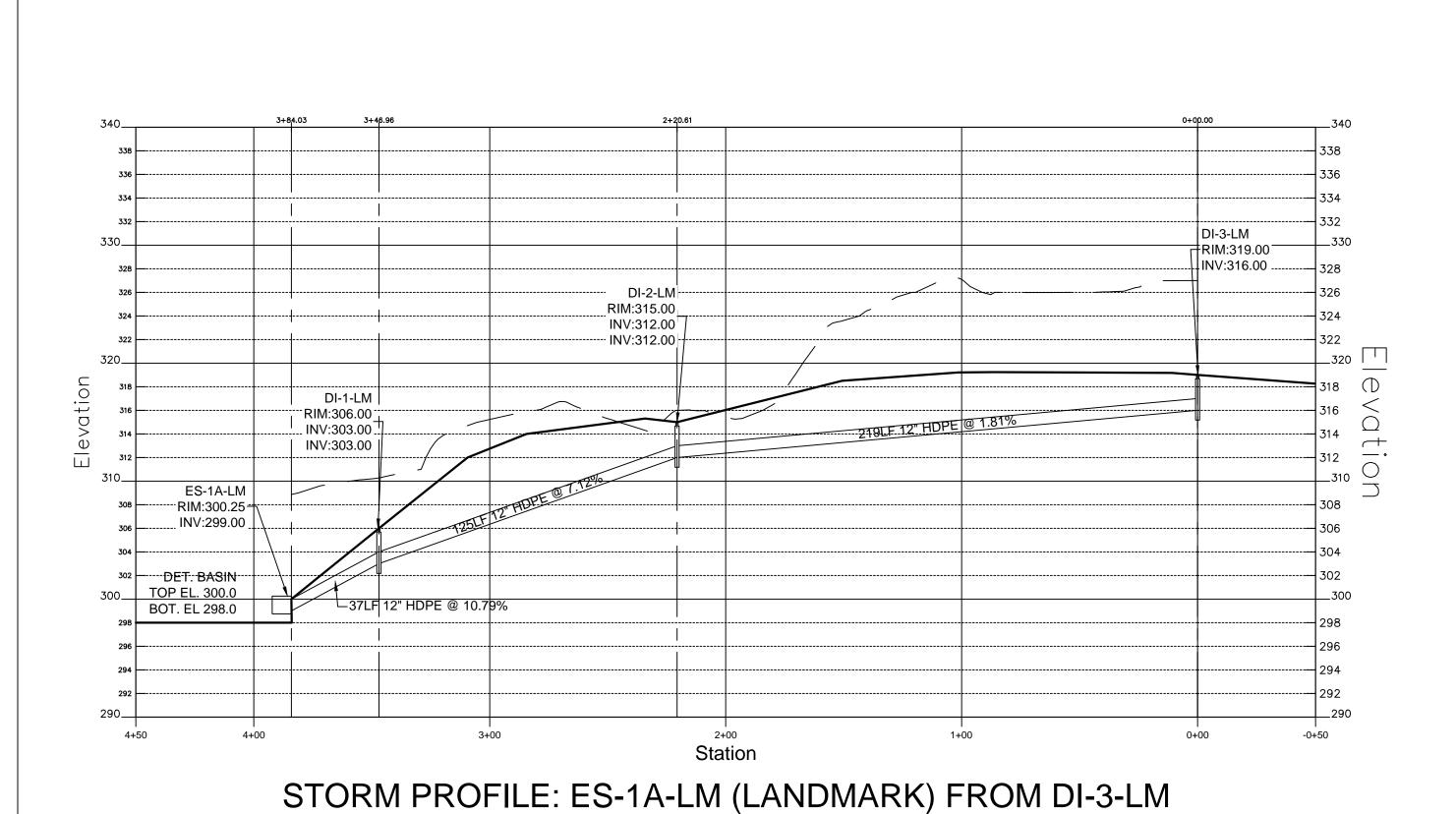
CHECKED BY: SESI




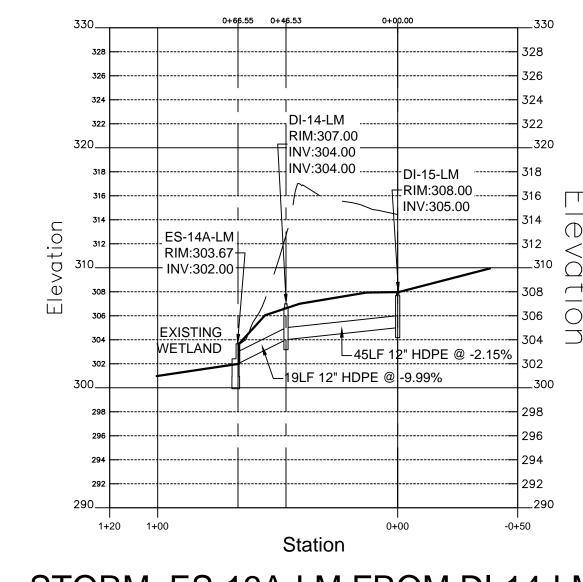




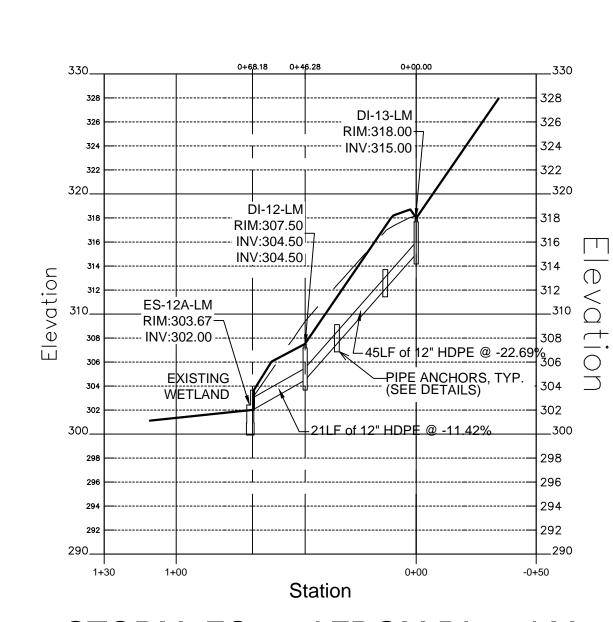








STORM: ES-13A-LM FROM DI-14-LM



STORM: ES-12 AFROM DI-13-LM

SUNY Purchase College LANDFILL CLOSURE **WORK PLAN** Purchase, New York

NYSDEC CASE No. R3-20180627-127

<u>APPLICANT</u> Purchase College Learning Corporation 735 Anderson Hill Road Purchase, NY 10577-1402

PLANNER, CIVIL ENGINEER

DIVNEY • TUNG • SCHWALBE

Divney Tung Schwalbe, LLP One North Broadway White Plains, NY 10601

P: 914.428.0010 F: 914.428.0017

Purchase College Learning Corporation 735 Anderson Hill Road Purchase, NY 10577-1402

LANDSCAPE ARCHITECT MKW and Associates, LLC 39 Park Avenue

Rutherford, NJ 07070 SURVEYOR THE CHAZEN COMPANIES

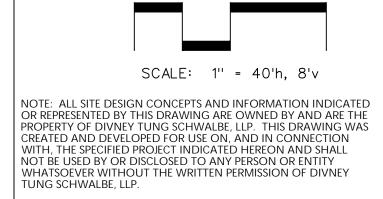
21 Fox Street

Poughkeepsie, NY 12601 ENVIROMENTAL / GEOTECHNICAL ENGINEER

SESI Consulting Engineers, PC 12A Maple Avenue Pine Brook, NJ 07058

WETLAND CONSULTANT WILLIAM KENNY ASSOCIATES LLC 195 Tunxis Hill Cutoff South Fairfield, CT 06825






WRITTEN DIMENSIONS ON THIS DRAWING SHALL HAVE PRECEDENCE OVER SCALED MEASUREMENTS. CONTRACTOR SHALL VERIFY AND BE RESPONSIBLE FOR ALL DIMENSIONS AND CONDITIONS ON THE JOB AND THIS OFFICE MUST BE NOTIFIED OF ANY VARIATIONS FROM DIMENSIONS AND CONDITIONS

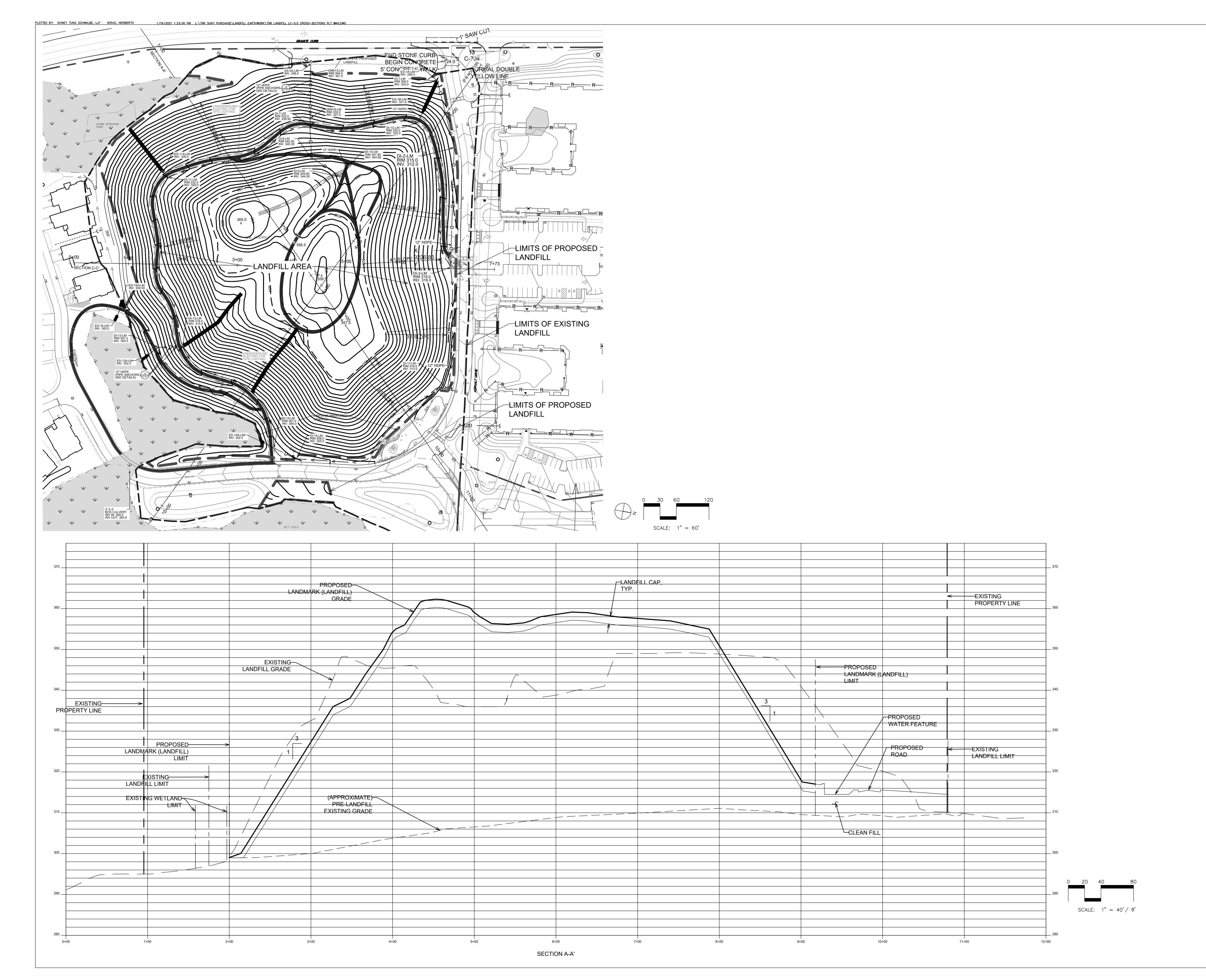
SHOWN BY THESE DRAWINGS. LEGAL NOTICE: IT IS A VIOLATION OF ARTICLE 145 OF THE NEW YORK STATE EDUCATION LAW FOR ANY PERSON TO ALTER THIS DOCUMENT IN ANY WAY EXCEPT AS PROVIDED IN SECTION 7209 (2), ARTICLE 145, NEW YORK STATE EDUCATION LAW.

© Copyright Divney Tung Schwalbe, LLP 2021 All rights reserved.

REVIS	SIONS	
NO.	DATE	ISSUE
1	01/20/21	PER NYSDEC COMMENTS
		-

STORM DRAIN **PROFILES**





SUNY
Purchase College
LANDFILL CLOSURE
WORK PLAN
Purchase, New York

NYSDEC CASE No. R3-20180627-127

APPLICANT

Purchase College Learning Corporation
735 Anderson Hill Road
Purchase, NY 10577-1402

PLANNER, CIVIL ENGINEER

DIVNEY • TUNG • SCHWALBE

Divney Tung Schwalbe, LLP One North Broadway White Plains, NY 10601

P: 914.428.0010 F: 914.428.0017

OWNER
Purchase College Learning Corporation
735 Anderson Hill Road
Purchase, NY 10577-1402

LANDSCAPE ARCHITECT

MKW and Associates, LLC 39 Park Avenue Rutherford, NJ 07070

SURVEYOR
THE CHAZEN COMPANIES
21 Fox Street

Poughkeepsie, NY 12601

ENVIROMENTAL /
GEOTECHNICAL ENGINEER

SESI Consulting Engineers, PC 12A Maple Avenue Pine Brook, NJ 07058

WETLAND CONSULTANT
WILLIAM KENNY ASSOCIATES LLC
195 Tunxis Hill Cutoff South
Fairfield, CT 06825



NOTE: ALL SITE DESIGN CONCEPTS AND INFORMATION INDICATED OR REPRESENTED BY THIS DRAWING ARE OWNED BY AND ARE THE PROPERTY OF DIVNEY TUNG SCHWALBE, LLP. THIS DRAWING WAS CREATED AND DEVELOPED FOR USE ON, AND IN CONNECTION WITH, THE SPECIFIED PROJECT INDICATED HEREON AND SHALL NOT BE USED BY OR DISCLOSED TO ANY PERSON OR ENTITY WHATSOEVER WITHOUT THE WRITTEN PERMISSION OF DIVNEY TUNG SCHWALBE, LLP.

WRITTEN DIMENSIONS ON THIS DRAWING SHALL HAVE PRECEDENCE OVER SCALED MEASUREMENTS. CONTRACTOR SHALL VERIFY AND BE RESPONSIBLE FOR ALL DIMENSIONS AND CONDITIONS ON THE JOB AND THIS OFFICE MUST BE NOTIFIED OF ANY VARIATIONS FROM DIMENSIONS AND CONDITIONS SHOWN BY THESE DRAWINGS.

LEGAL NOTICE: IT IS A VIOLATION OF ARTICLE 145 OF THE NEW YORK STATE EDUCATION LAW FOR ANY PERSON TO ALTER THIS


DOCUMENT IN ANY WAY EXCEPT AS PROVIDED IN SECTION 7209 (2), ARTICLE 145, NEW YORK STATE EDUCATION LAW.

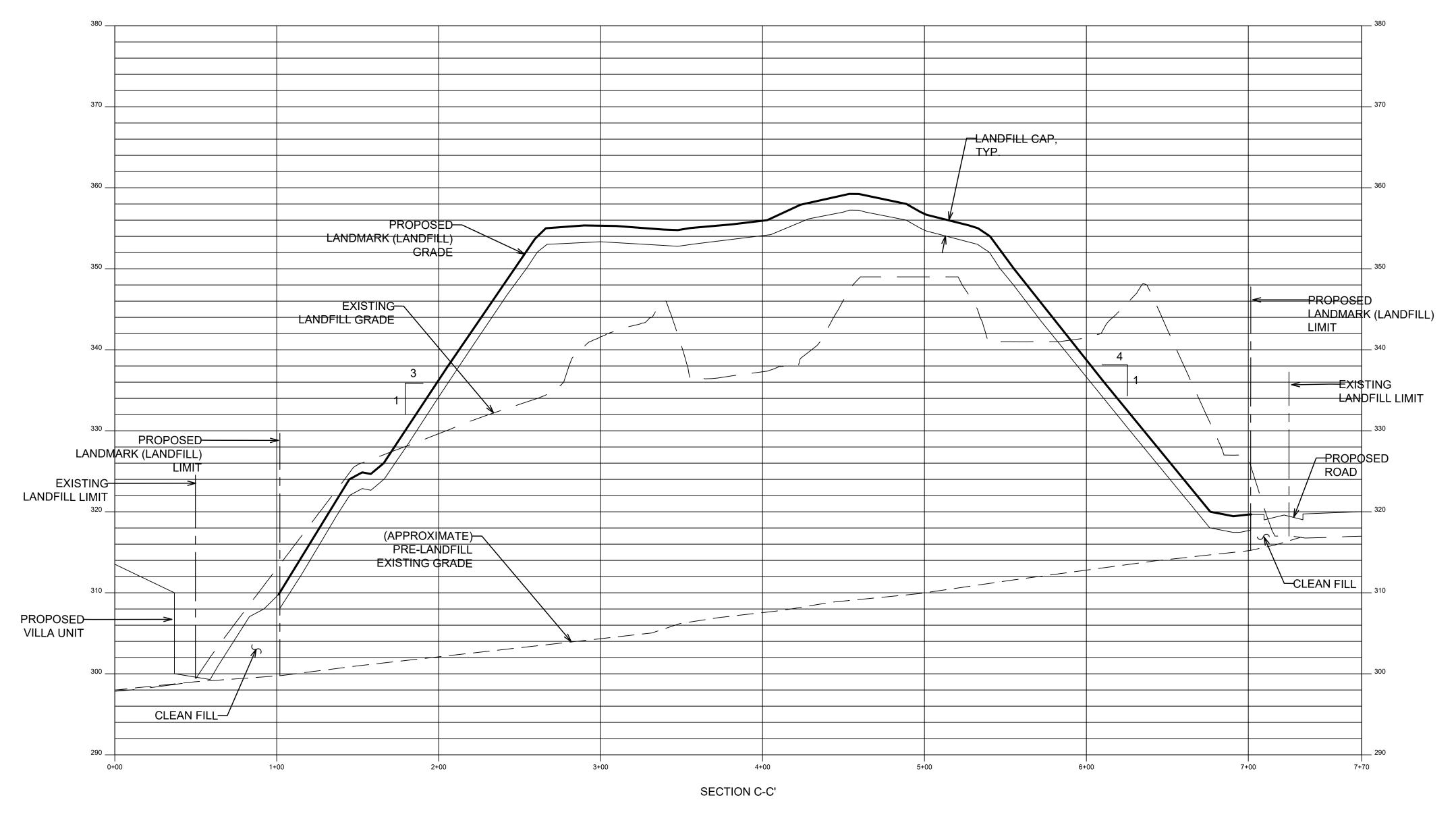
© Copyright Divney Tung Schwalbe, LLP 2021 All rights reserved.

DATE	ISSUE
01/20/21	PER NYSDEC COMMENTS

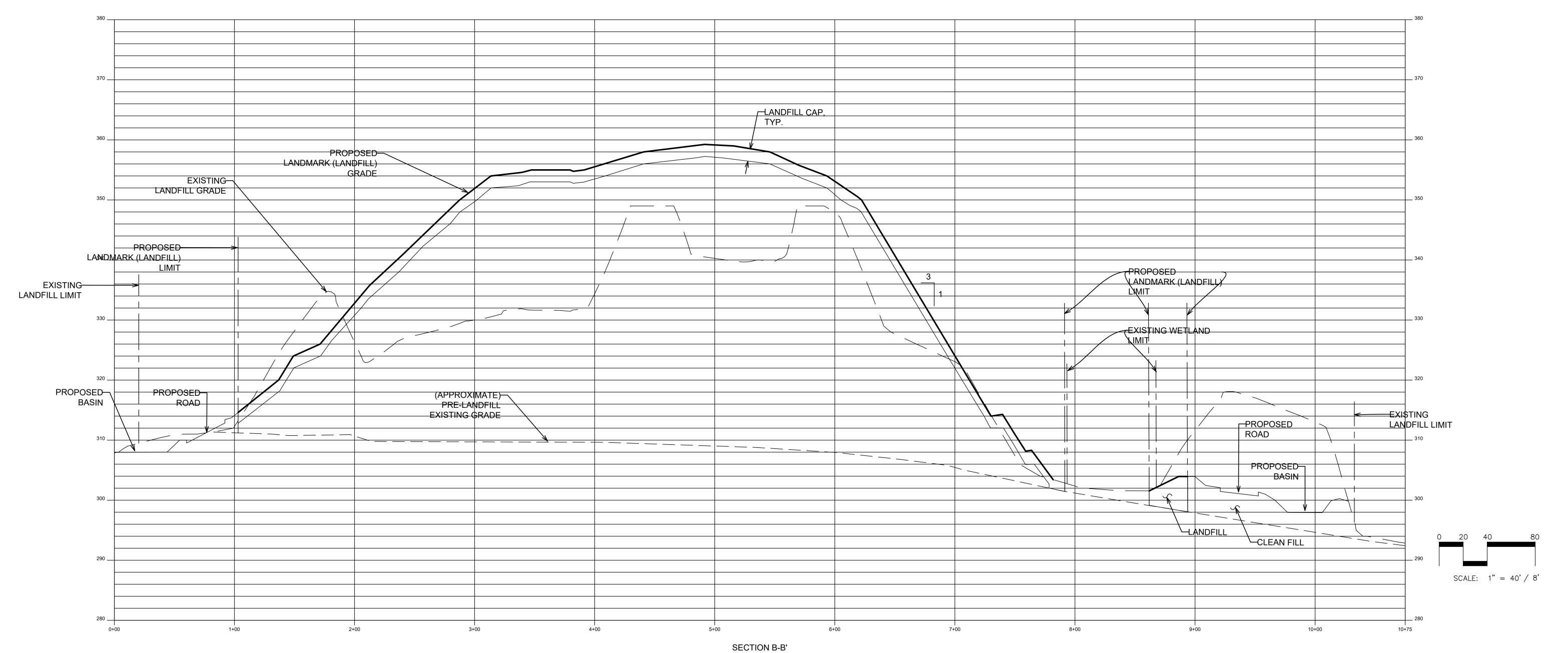
DRAWING

LANDFILL CROSS-SECTION





PLOTTED BY: DIVNEY TUNG SCHWALBE, LLP VERAS, HERIBERTO 1/19/2021 1:24:01 PM L:\796 SUNY PURCHASE\LANDFILL EARTHWORK\796 LANDFILL LC-5.0 CROSS-SECTIONS PLT @40.DWG



SUNY

Purchase College LANDFILL CLOSURE **WORK PLAN** Purchase, New York

NYSDEC CASE No. R3-20180627-127

<u>APPLICANT</u>

Purchase College Learning Corporation 735 Anderson Hill Road Purchase, NY 10577-1402

PLANNER, CIVIL ENGINEER

DIVNEY • TUNG • SCHWALBE Intelligent Land Use

Divney Tung Schwalbe, LLP One North Broadway White Plains, NY 10601

P: 914.428.0010 F: 914.428.0017

OWNER Purchase College Learning Corporation 735 Anderson Hill Road Purchase, NY 10577-1402

LANDSCAPE ARCHITECT MKW and Associates, LLC 39 Park Avenue Rutherford, NJ 07070

SURVEYOR THE CHAZEN COMPANIES 21 Fox Street

Poughkeepsie, NY 12601

ENVIROMENTAL / GEOTECHNICAL ENGINEER SESI Consulting Engineers, PC 12A Maple Avenue Pine Brook, NJ 07058

WETLAND CONSULTANT WILLIAM KENNY ASSOCIATES LLC 195 Tunxis Hill Cutoff South Fairfield, CT 06825



NOTE: ALL SITE DESIGN CONCEPTS AND INFORMATION INDICATED OR REPRESENTED BY THIS DRAWING ARE OWNED BY AND ARE THE PROPERTY OF DIVINEY TUNG SCHUME CALL. LIP. THIS DRAWING WAS CREATED AND DEVELOPED FOR USE ON, AND IN CONNECTION WITH, THE SPECIFIED PROJECT INDICATED HEREON AND SHALL NOT BE USED BY OR DISCLOSED TO ANY PERSON OR ENTITY WHATSOEVER WITHOUT THE WRITTEN PERMISSION OF DIVNEY TUNG SCHWALBE, LLP. WRITTEN DIMENSIONS ON THIS DRAWING SHALL HAVE PRECEDENCE OVER SCALED MEASUREMENTS. CONTRACTOR SHALL VERIFY AND BE RESPONSIBLE FOR ALL DIMENSIONS AND CONDITIONS ON THE JOB AND THIS OFFICE MUST BE NOTIFIED

LEGAL NOTICE: IT IS A VIOLATION OF ARTICLE 145 OF THE NEW YORK STATE EDUCATION LAW FOR ANY PERSON TO ALTER THIS DOCUMENT IN ANY WAY EXCEPT AS PROVIDED IN SECTION 7209 (2), ARTICLE 145, NEW YORK STATE EDUCATION LAW.


OF ANY VARIATIONS FROM DIMENSIONS AND CONDITIONS

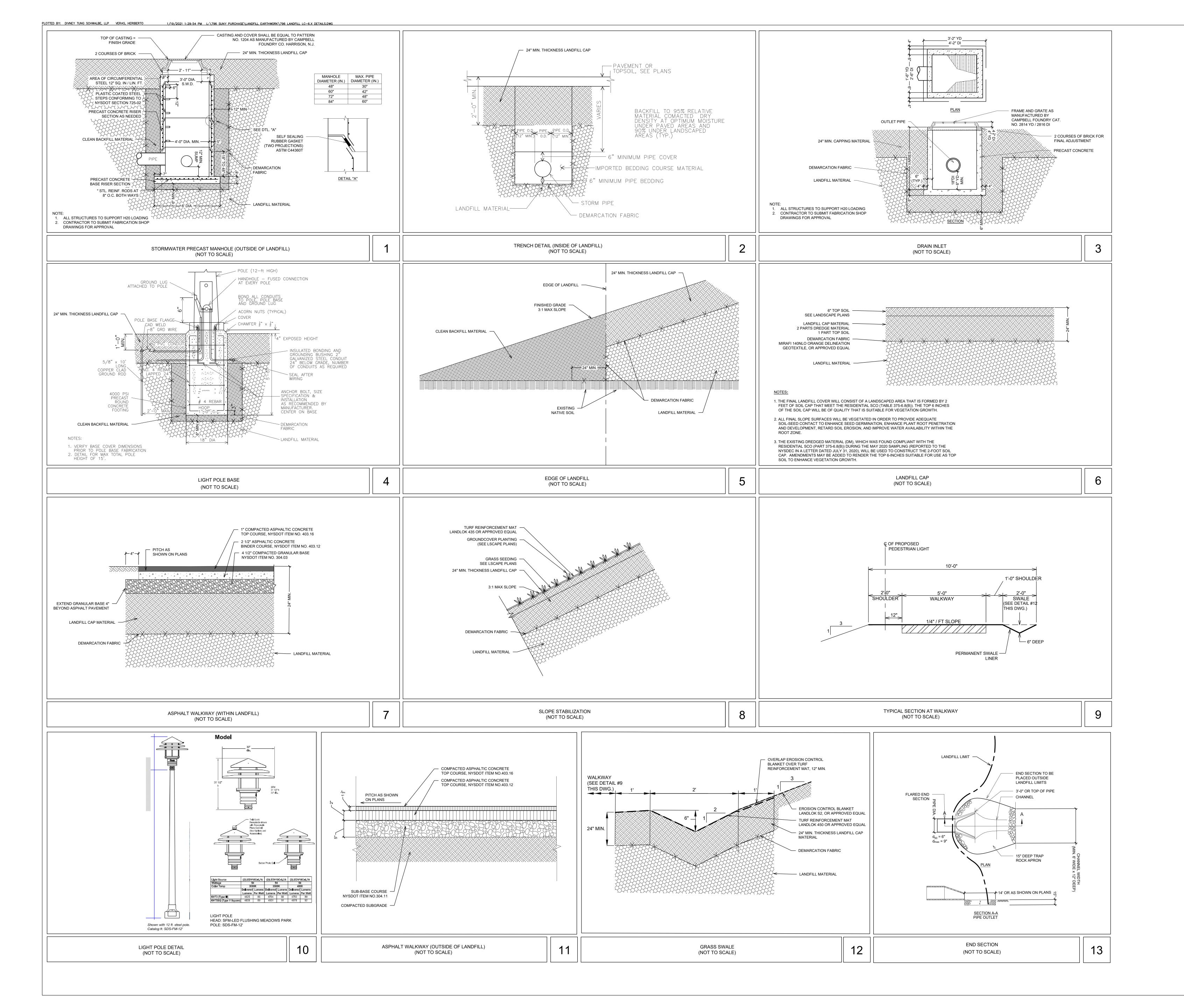
© Copyright Divney Tung Schwalbe, LLP 2021 All rights reserved.

SHOWN BY THESE DRAWINGS.

NO.	DATE	ISSUE
1	01/20/21	PER NYSDEC COMMENTS
	·	

LANDFILL CROSS-SECTION





SUNY
Purchase College
LANDFILL CLOSURE
WORK PLAN
Purchase, New York

NYSDEC CASE No. R3-20180627-127

APPLICANT

Purchase College Learning Corporation 735 Anderson Hill Road Purchase, NY 10577-1402

PLANNER, CIVIL ENGINEER

DIVNEY • TUNG • SCHWALBE

Divney Tung Schwalbe, LLP One North Broadway White Plains, NY 10601

P: 914.428.0010 F: 914.428.0017

OWNER

Purchase College Learning Corporation
735 Anderson Hill Road
Purchase, NY 10577-1402

LANDSCAPE ARCHITECT
MKW and Associates, LLC
39 Park Avenue
Rutherford, NJ 07070

SURVEYOR

THE CHAZEN COMPANIES
21 Fox Street

Poughkeepsie, NY 12601

ENVIROMENTAL /
GEOTECHNICAL ENGINEER

SESI Consulting Engineers, PC
12A Maple Avenue
Pine Brook, NJ 07058

WETLAND CONSULTANT
WILLIAM KENNY ASSOCIATES LLC
195 Tunxis Hill Cutoff South
Fairfield, CT 06825

NOTE: ALL SITE DESIGN CONCEPTS AND INFORMATION INDICATED OR REPRESENTED BY THIS DRAWING ARE OWNED BY AND ARE THE PROPERTY OF DIVNEY TUNG SCHWALBE, LLP. THIS DRAWING WAS CREATED AND DEVELOPED FOR USE ON, AND IN CONNECTION WITH, THE SPECIFIED PROJECT INDICATED HEREON AND SHALL NOT BE USED BY OR DISCLOSED TO ANY PERSON OR ENTITY WHATSOEVER WITHOUT THE WRITTEN PERMISSION OF DIVNEY TUNG SCHWALBE, LLP.

WRITTEN DIMENSIONS ON THIS DRAWING SHALL HAVE PRECEDENCE OVER SCALED MEASUREMENTS. CONTRACTOR SHALL VERIFY AND BE RESPONSIBLE FOR ALL DIMENSIONS AND CONDITIONS ON THE JOB AND THIS OFFICE MUST BE NOTIFIED OF ANY VARIATIONS FROM DIMENSIONS AND CONDITIONS SHOWN BY THESE DRAWINGS.

LEGAL NOTICE: IT IS A VIOLATION OF ARTICLE 145 OF THE NEW YORK STATE EDUCATION LAW FOR ANY PERSON TO ALTER THIS DOCUMENT IN ANY WAY EXCEPT AS PROVIDED IN SECTION 7209 (2), ARTICLE 145, NEW YORK STATE EDUCATION LAW.


© Copyright Divney Tung Schwalbe, LLP 2021 All rights reserved.

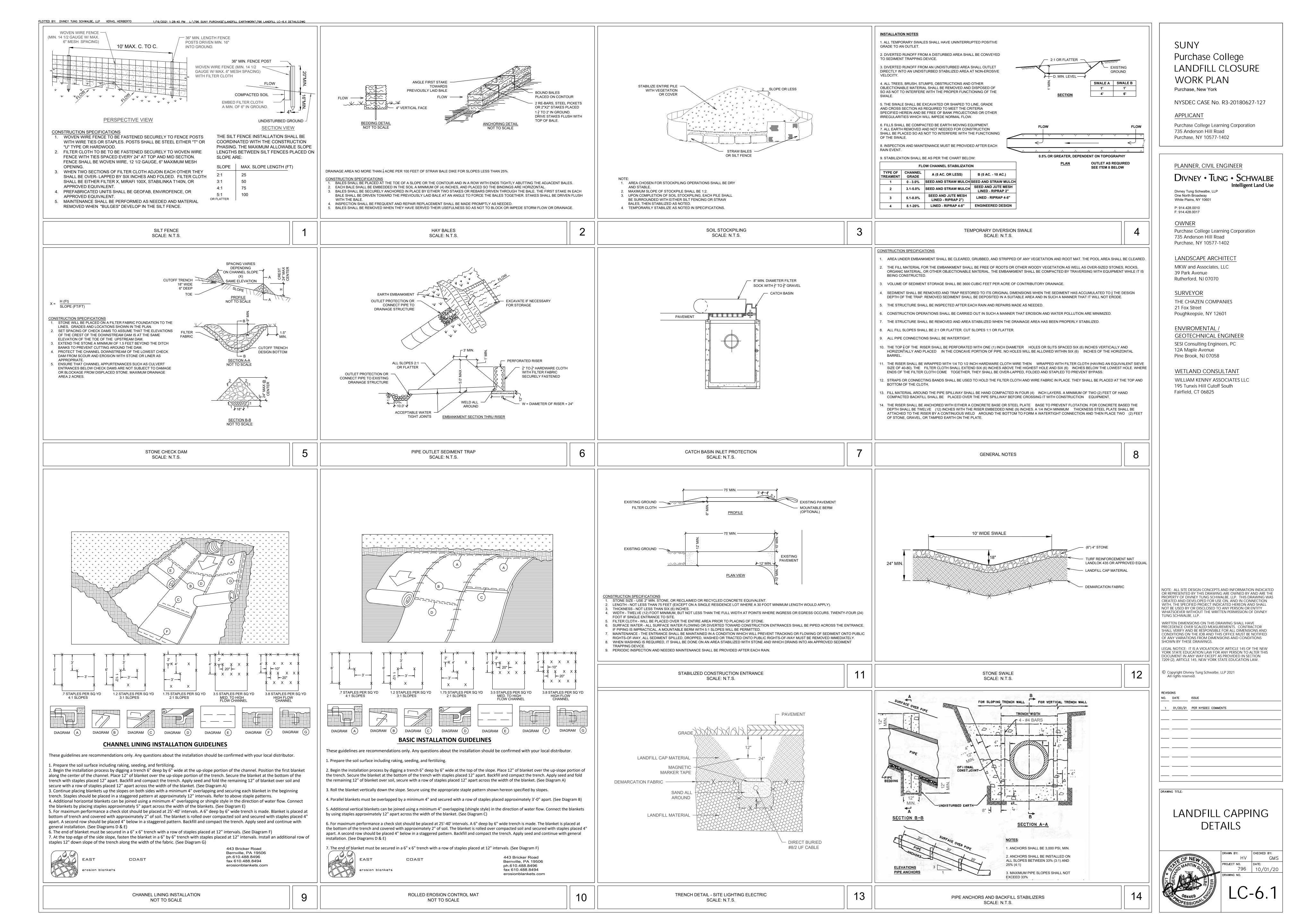
NO. DATE ISSUE

1 01/20/21 PER NYSDEC COMMENTS

DRAWIN

LANDFILL CAPPING DETAILS







PLOTTED BY: DIVNEY TUNG SCHWALBE, LLP BREANA PARIAN 1/19/2021 3:47:48 PM M:\2015 PROJECTS\PL15006_SUNY PURCHASE 2015\MKW\CURRENT\DEC SUBMISSION\L1.0_PLANTING PLAN.DWG

SHADE TREE

EVERGREEN TREE

ORNAMENTAL TREE

PLANTING BEDS

RAIN GARDEN/ BIORETENTION PLANTING

SEEDED BUTTERFLY MEADOW

SEEDED MEADOW

SEEDED LAWN

SEEDED LAWN (UNMOWN)

PLANT LIST		
	BOTANICAL NAME	COMMON NAME
SHADE TREES		
	Acer rubrum	Red Maple
	Celtis occidentalis	Hackberry
	Gymnocladus dioicus	Kentucky Coffee Tree
	Quercus palustris	Pin Oak
EVERGREEN TREE	S	,
	Picea glauca	White Spruce
	Pinus strobus	Eastern White Pine
	Thuja occidentalis	Arborvitae
ORNAMENTAL TRE	ES	
	Amelanchier canadensis	Amelanchier
	Betula populifolia	Grey Birch
	Salix discolor	American Pussy Willow
DECIDUOUS SHRUI	BS	
	Aronia arbutifolia	Red Chokeberry
	Aronia melanocarpa	Black Chokeberry
	Clethra alnifolia	Summersweet
	Cornus racemosa	Gray Dogwood
	Itea virginica	Sweetspire
	llex verticillata	Winterberry Holly
	Rhus aromatica 'Gro-Low'	Gro-Low Sumac
	Rhus typhina	Staghorn Sumac
EVERGREEN SHRU		
	llex glabra	Inkberry Holly
	Myrica pensylvanica	Northern Bayberry
PERENNIALS		
	Achillea millefolium	Yarrow
	Asclepias tuberosa	Butterfly Weed
	Aster novi-angliae	New England Aster
	Buddlea davidii	Butterfly Bush
	Echinacea purpurea	Purple Coneflower
	Eupatorium dubium	Three-nerved Joe Pye Weed
	Liatris sp.	Blazing Stars
	Rudbeckia triloba	Black-Eyed Susan
	Solidago sp.	Goldenrod
SEED MIX	. 3 F.	
WII/X	Butterfly Meadow Seed Mix	Ernmx 179
	Meadow Seed Mix	Ernmx 122
	Seeded Lawn Mix	Ernmx 113
	Occupa Lawii Mix	LITHIN 110

SUNY Purchase College LANDFILL CLOSURE **WORK PLAN** Purchase, New York

NYSDEC CASE No. R3-20180627-127

<u>APPLICANT</u>

Purchase College Learning Corporation 735 Anderson Hill Road Purchase, NY 10577-1402

PLANNER, CIVIL ENGINEER

DIVNEY • TUNG • SCHWALBE Intelligent Land Use

Divney Tung Schwalbe, LLP One North Broadway White Plains, NY 10601

P: 914.428.0010 F: 914.428.0017

OWNER

Purchase College Learning Corporation 735 Anderson Hill Road Purchase, NY 10577-1402

LANDSCAPE ARCHITECT MKW and Associates, LLC 39 Park Avenue

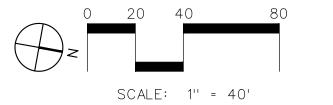
Rutherford, NJ 07070 SURVEYOR THE CHAZEN COMPANIES

Poughkeepsie, NY 12601

21 Fox Street

ENVIROMENTAL / GEOTECHNICAL ENGINEER SESI Consulting Engineers, PC 12A Maple Avenue Pine Brook, NJ 07058

WETLAND CONSULTANT WILLIAM KENNY ASSOCIATES LLC 195 Tunxis Hill Cutoff South Fairfield, CT 06825




NOTE: ALL SITE DESIGN CONCEPTS AND INFORMATION INDICATED OR REPRESENTED BY THIS DRAWING ARE OWNED BY AND ARE THE PROPERTY OF DIVNEY TUNG SCHWALBE, LLP. THIS DRAWING WAS CREATED AND DEVELOPED FOR USE ON, AND IN CONNECTION WITH, THE SPECIFIED PROJECT INDICATED HEREON AND SHALL NOT BE USED BY OR DISCLOSED TO ANY PERSON OR ENTITY WHATSOEVER WITHOUT THE WRITTEN PERMISSION OF DIVNEY TUNG SCHWALBE, LLP. WRITTEN DIMENSIONS ON THIS DRAWING SHALL HAVE PRECEDENCE OVER SCALED MEASUREMENTS. CONTRACTOR SHALL VERIFY AND BE RESPONSIBLE FOR ALL DIMENSIONS AND CONDITIONS ON THE JOB AND THIS OFFICE MUST BE NOTIFIED OF ANY VARIATIONS FROM DIMENSIONS AND CONDITIONS SHOWN BY THESE DRAWINGS.

LEGAL NOTICE: IT IS A VIOLATION OF ARTICLE 145 OF THE NEW YORK STATE EDUCATION LAW FOR ANY PERSON TO ALTER THIS DOCUMENT IN ANY WAY EXCEPT AS PROVIDED IN SECTION 7209 (2), ARTICLE 145, NEW YORK STATE EDUCATION LAW.

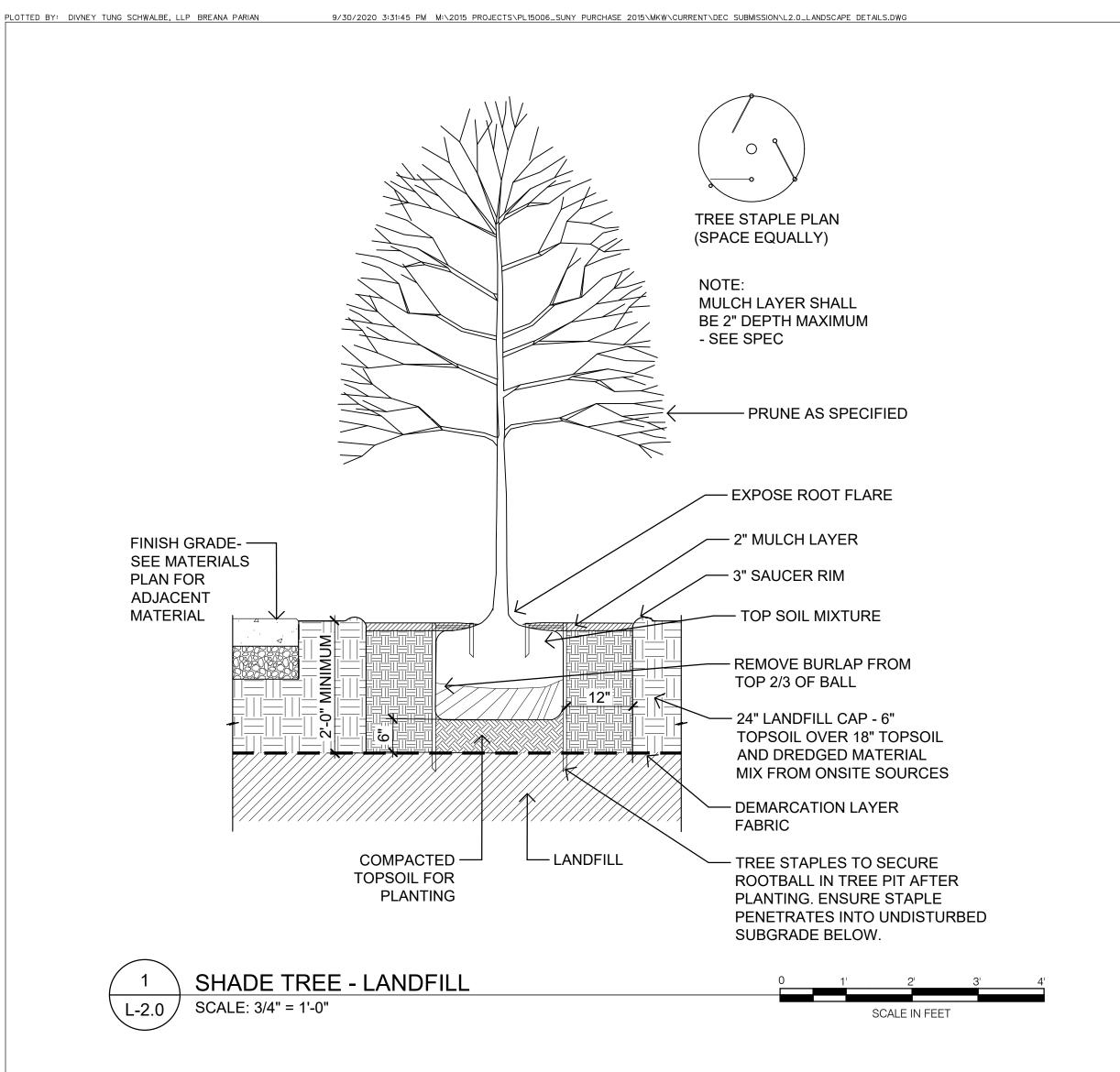
© Copyright Divney Tung Schwalbe, LLP 2020 All rights reserved.

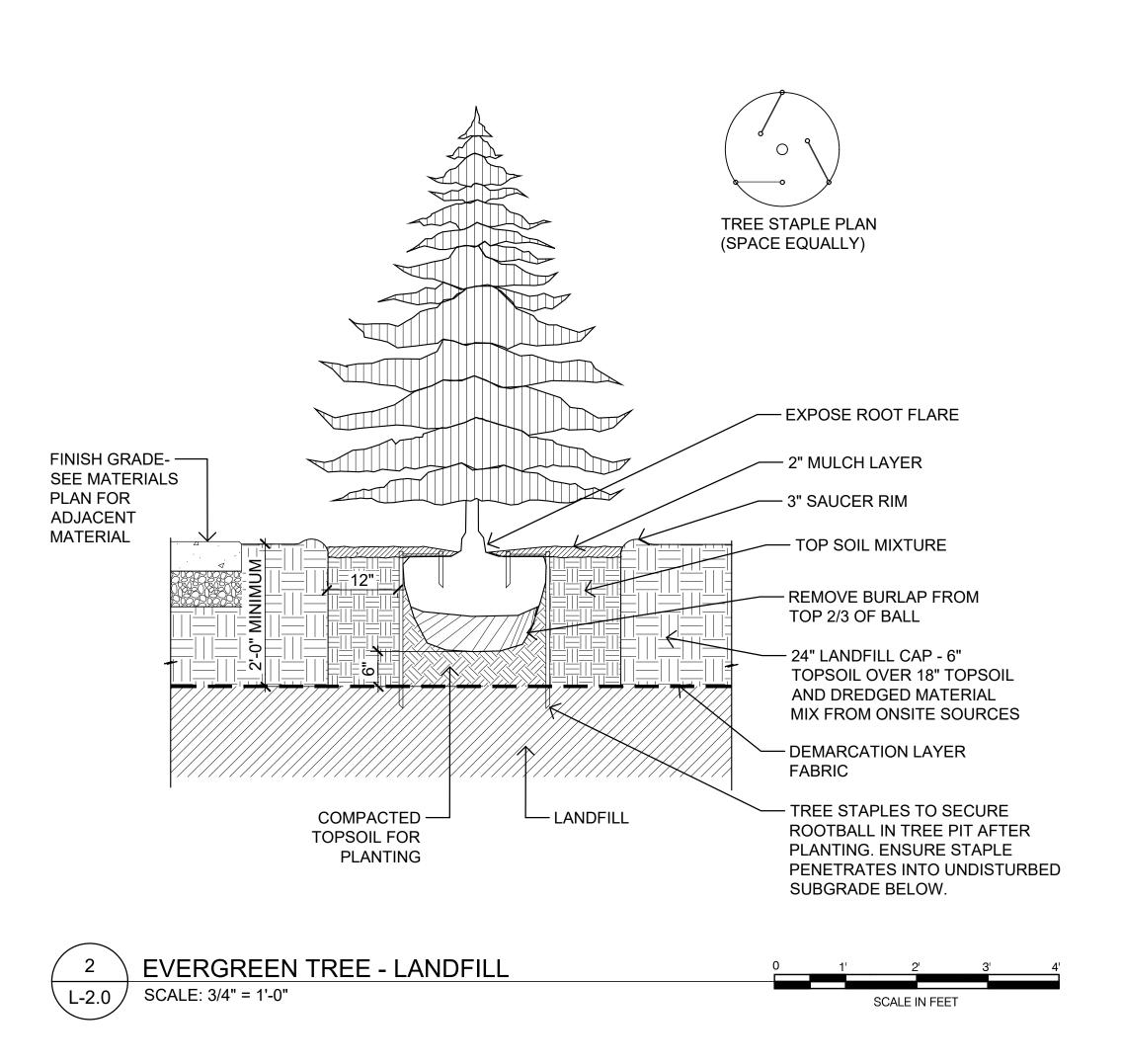
NO.	DATE	ISSUE
1	01/20/21	PER NYSDEC COMMENTS

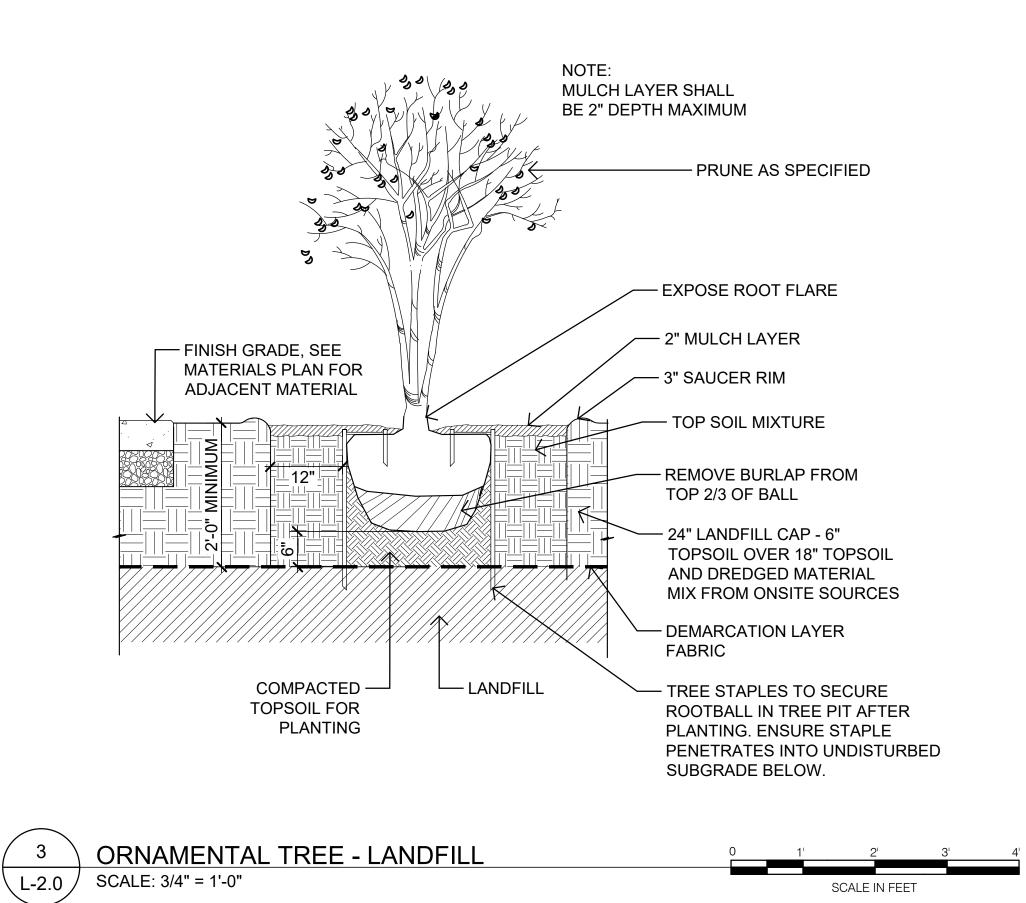
PLANTING

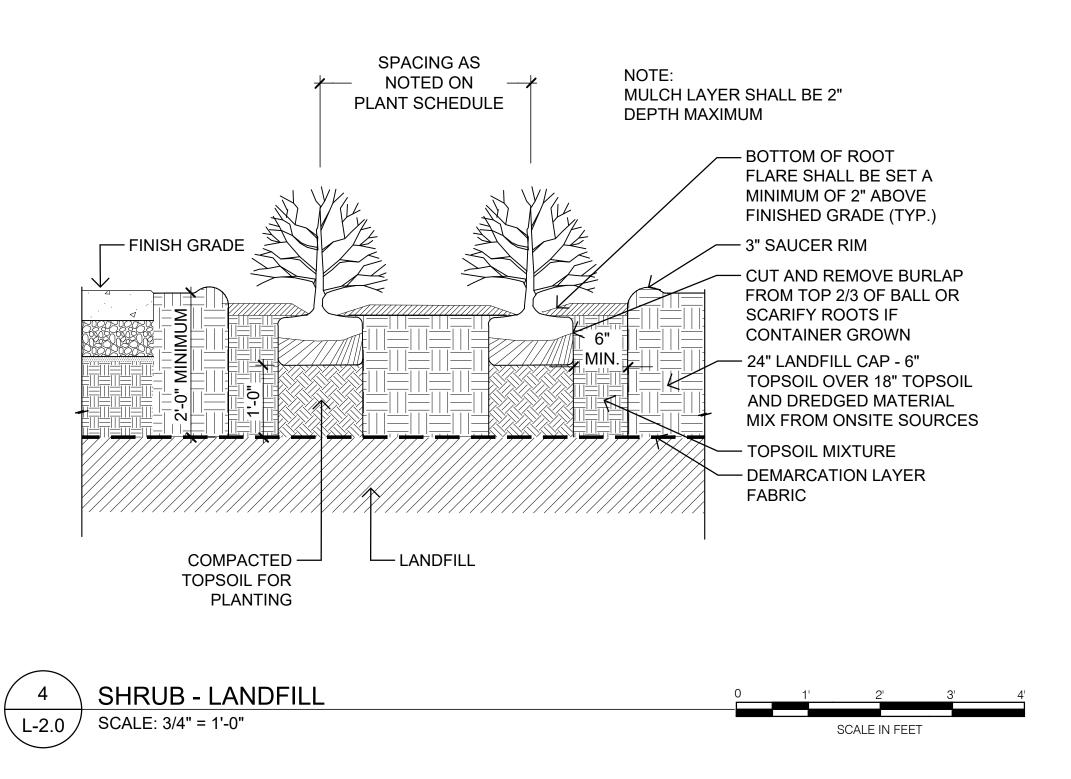


PLAN









SUNY Purchas

Purchase College LANDFILL CLOSURE WORK PLAN Purchase, New York

NYSDEC CASE No.
R3-20180627-127
APPLICANT

Purchase College Learning
Corporation
735 Anderson Hill Road

Purchase, NY 10577-1402

PLANNER, CIVIL ENGINEER

DIVNEY • TUNG • SCHWALBE Intelligent Land Use

Divney Tung Schwalbe, LLP One North Broadway White Plains, NY 10601 P: 914.428.0010

F: 914.428.0017

OWNER

Purchase College Learning
Corporation
735 Anderson Hill Road
Purchase, NY 10577—1402

LANDSCAPE ARCHITECT

LLC
39 Park Avenue
Rutherford, NJ 07070
SURVEYOR
THE CHAZEN

MKW and Associates,

COMPANIES
21 Fox Street
Poughkeepsie, NY
12601
ENVIROMENTAL /
GEOTECHNICAL ENGINEER
SESI Consulting Engineers, PC
12A Maple Avenue
Pine Brook, NJ 07058

WETLAND CONSULTANT
WILLIAM KENNY ASSOCIATES
LLC
195 Tunxis Hill Cutoff South
Fairfield, CT 06825



NOTE: ALL SITE DESIGN CONCEPTS AND INFORMATION INDICATED OR REPRESENTED BY THIS DRAWING ARE OWNED BY AND ARE THE PROPERTY OF DIVNEY TUNG SCHWALBE, LLP. THIS DRAWING WAS CREATED AND DEVELOPED FOR USE ON, AND IN CONNECTION WITH, THE SPECIFIED PROJECT INDICATED HEREON AND SHALL NOT BE USED BY OR DISCLOSED TO ANY PERSON OR ENTITY WHATSOEVER WITHOUT THE WRITTEN PERMISSION OF DIVNEY TUNG SCHWALBE, LLP. WRITTEN DIMENSIONS ON THIS DRAWING SHALL HAVE PRECEDENCE OVER SCALED MEASUREMENTS. CONTRACTOR SHALL VERIFY AND BE RESPONSIBLE FOR ALL DIMENSIONS AND CONDITIONS ON THE JOB AND THIS OFFICE MUST BE NOTIFIED OF ANY VARIATIONS FROM DIMENSIONS AND CONDITIONS SHOWN BY THESE DRAWINGS.

LEGAL NOTICE: IT IS A VIOLATION OF ARTICLE 145 OF THE NEW YORK STATE EDUCATION LAW FOR ANY PERSON TO ALTER THIS DOCUMENT IN ANY WAY EXCEPT AS PROVIDED IN SECTION 7209 (2), ARTICLE 145, NEW YORK STATE EDUCATION LAW.

© Copyright Divney Tung Schwalbe, LLP 2020 All rights reserved.

NO.	DATE	ISSUE
11	01/20/21	PER NYSDEC COMMENTS

DRAWING TITLE

REVISIONS

PLANTING DETAILS

